# **STRATFORD MINING COMPLEX**

Monthly Compliance Noise Monitoring April 2020

# **Prepared for:**

Stratford Coal Pty Ltd PO Box 168 Gloucester NSW 2442



## PREPARED BY

SLR Consulting Australia Pty Ltd ABN 29 001 584 612 10 Kings Road New Lambton NSW 2305 Australia (PO Box 447 New Lambton NSW 2305) T: +61 2 4037 3200

E: newcastleau@slrconsulting.com www.slrconsulting.com

## **BASIS OF REPORT**

This report has been prepared by SLR Consulting Australia Pty Ltd (SLR) with all reasonable skill, care and diligence, and taking account of the timescale and resources allocated to it by agreement with Stratford Coal Pty Ltd (the Client). Information reported herein is based on the interpretation of data collected, which has been accepted in good faith as being accurate and valid.

This report is for the exclusive use of the Client. No warranties or guarantees are expressed or should be inferred by any third parties. This report may not be relied upon by other parties without written consent from SLR.

SLR disclaims any responsibility to the Client and others in respect of any matters outside the agreed scope of the work.

## DOCUMENT CONTROL

Reference	Date	Prepared	Checked	Authorised
630.11771-R29-v1.0	22 May 2020	Shannon Harvey	Martin Davenport	Martin Davenport



## **CONTENTS**

Table 5

Table 6 Table 7

Table 8 Table 9

1	INTRODUCTION	5
2	SMC NOISE CRITERIA	6
2.1	Project Approval Schedule 3 Environmental Performance Conditions	6
2.2	EPL Noise Limits – SMC Operations	8
2.3	Noise Limits at the Nominated Attended Noise Monitoring Locations	8
2.4	Assessment of Low-frequency Emissions	8
3	OPERATIONAL NOISE MONITORING METHODOLOGY	9
3.1	General Requirements	9
3.2	Operator-attended Noise Monitoring Locations	10
4	RESULTS	12
4.1	Operator-attended Noise Monitoring – SMC Operational Activity	12
4.1.1	Operator-attended Noise Survey Results – 'Atkins"	13
Table 4	Predicted LA1(1minute) Noise Levels at the Receivers to the North of 'Atkins'	14
4.1.2	Operator-attended Noise Survey Results - 'Clarke'	15
4.1.3	Operator-attended Noise Survey Results - 'Hall'	16
4.1.4	Operator-attended Noise Survey Results - 'Lowrey'	17
4.1.5	Operator-attended Noise Survey Results - 'Pryce-Jones'	18
4.1.6	Operator-attended Noise Survey Results – 'Van der Drift'	19
4.1.7	Operator-attended Noise Survey Results – 'Greenwood'	20
4.2	RTNM Verification Monitoring	21
5	PERFORMANCE ASSESSMENT	21
6	SLEEP DISTURBANCE	22
7	CONCLUSION	23
DOCU	MENT REFERENCES	
TABLES		
Table 1	Noise Limits for the Nominated Noise Monitoring Locations	8
Table 2	SMC Operational Noise Monitoring Locations	10
Table 3	Operator-attended Noise Survey Results - 'Atkins'	
Table 4	Predicted LA1(1minute) Noise Levels at the Receivers to the North of 'Atkins'	14



Attended Noise Survey Results – 'Van der Drift'......19

## **CONTENTS**

Table 10	Attended Noise Survey Results – 'Greenwood'	20
Table 11	Attended Noise Survey Results – Real Time Noise Monitoring Locations	
Table 12	Performance Assessment - Operations	21
Table 13	Performance Assessment – Sleep Disturbance	22
FLOUIDES		
FIGURES		
Figure 1	Stratford Mining Complex Attended Noise Monitoring Locations	11

## **APPENDICES**

Appendix A Acoustic terminology Appendix B Operator Attended Noise Survey Charts



## 1 Introduction

Stratford Coal Pty Limited (SCPL), a wholly owned subsidiary of Yancoal Australia Limited (Yancoal), has commissioned SLR Consulting Australia Pty Ltd (SLR) to conduct monthly noise monitoring for the Stratford Mining Complex (SMC) operations guided by the requirements of the Stratford Mining Complex (Stratford Extension Project) Noise Management Plan (NMP), Document No. NMP-R03-A, dated 17 June 2019. This report presents the results and findings from the operator-attended noise surveys conducted on Wednesday 29 April 2020.

It is understood that the SMC collectively comprises the Bowens Road North Open Cut (BRNOC), Avon North Open Cut, Stratford East Open Cut, Roseville West Open Cut and the associated coal processing and handling facilities. Run-of-mine (ROM) coal from the SCM is processed then loaded and railed on the North Coast Railway to the port of Newcastle.

The objectives of the noise monitoring programme for this operating period were as follows:

- Conduct three rounds of external operator-attended noise measurements at the seven nominated locations, representative of receivers in the area surrounding the SMC. The seven nominated external operator-attended noise measurement locations are:
  - · Atkins Off Wenhams Cox Road, Stratford
  - Clarke Off Wenhams Cox Road, Stratford
  - Hall Upper Avon Road
  - Lowrey Off Crowthers Road, Stratford
  - Pryce Jones The Bucketts Way, Craven
  - Van der Drift Wood Street. Stratford
  - Greenwood Off Glen Road, Craven

Noise monitoring will occur for a day, evening and night period. The day, evening and night periods being those defined in the NSW *Industrial Noise Policy* (EPA 2000).

- The operator will quantify and characterise the maximum (Lamax) and the intrusive (Laeq and Lceq) noise level contributions from SMC operations over a 15 minute measurement period. In addition, the operator will quantify and characterise the overall levels of ambient noise (i.e. Lamax, La1, La10, La50, La90, and Laeq) over the 15 minute measurement interval.
- Assess the noise emissions of SMC and determine compliance with respect to the limits contained in the NMP.

In addition to monthly noise monitoring at the nominated residential receivers, the NMP requires quarterly noise monitoring of rail activity and verification monitoring of the Real Time Noise Monitor (RTNM) network.

The following report uses specialist acoustic terminology. An explanation of common terms is provided in **Appendix A**.



## 2 SMC Noise Criteria

The figures presented in this Section are extracts from the *Stratford Extension Project* (SSD-4966) Development Consent dated 29 May 2015.

# 2.1 Project Approval Schedule 3 Environmental Performance Conditions

#### **ACQUISITION UPON REQUEST**

 Upon receiving a written request for acquisition from an owner of the land listed in Table 1, the Applicant shall acquire the land in accordance with the procedures in conditions 5-6 of Schedule 4.

Table 1: Land subject to acquisition upon request

Property ID							
40/51/Cr1 – L. Blanch	42 – D. Blanch						
Cr7 – Pryce-Jones	Cr 2 – Boorer						

Note: To interpret the location referred to in Table 1 see the applicable figure in Appendix 5.

However, the obligation to acquire a property does not apply if the Applicant has a negotiated agreement with the owner/s of the relevant land that sets aside acquisition under the terms of this consent, and the Applicant has advised the Department in writing of the terms of this agreement.

#### ADDITIONAL MITIGATION UPON REQUEST

2. Upon receiving a written request from the owner of any residence on the land listed in Tables 1 and 2, the Applicant shall implement additional noise mitigation measures (such as double glazing, insulation, and/or air conditioning) at the residence in consultation with the owner. These measures must be reasonable and feasible and directed towards reducing the noise impacts of the development on the residence.

If within 3 months of receiving this request from the owner, the Applicant and the owner cannot agree on the measures to be implemented, or there is a dispute about the implementation of these measures, then either party may refer the matter to the Secretary for resolution.

Table 2: Land subject to additional noise mitigation upon request

Property ID	Property ID
31(1) - Isaac	60 – Healy / Greenwood
44 - Cross / Jane	36 - Wallace
37 – Worth	29 – Ward
15(3) – Falla	

Note: To interpret the locations referred to in Table 2 see the applicable figure in Appendix 5.

However, the obligation to implement noise mitigation measures does not apply if the Applicant has a negotiated agreement with the owner/s of the relevant residence or land that sets aside noise mitigation measures under the terms of this consent, and the Applicant has advised the Department in writing of the terms of this agreement.



## NOISE

### **Hours of Operation**

3. The Applicant shall comply with the operating hours in Table 3.

Table 3: Operating hours

Activity	Operating Hours
Open cut mining operations in the Bowens Road North and Roseville West Extension pits     Recovery and transport of CHPP rejects for re-processing     Construction of the noise mitigation bunds on the western side of the Avon North, Roseville West Extension and Stratford East pits	7 am to 6 pm, 7 days per week
<ul> <li>Open cut mining operations in the Avon North and Stratford East pits</li> <li>Coal processing, loading and dispatch of product coal trains</li> </ul>	24 hours a day, 7 days per
Maintenance activities	week

## Noise Criteria

 The Applicant shall ensure that the noise generated by the development does not exceed the criteria in Table 4 at any residence on privately-owned land.

Table 4: Noise criteria dB(A)

Land	Land Day LAeq(15 min)		Night L <sub>Aeq(15 min)</sub>	Night L <sub>A1 (1 min)</sub>	
40/51/Cr1 – L. Blanch	43	43	43	50	
Cr7 – Pryce-Jones	43	43	43	49	
42 – D. Blanch	42	42	42	50	
Cr 2 – Boorer	41	41	41	49	
31(1) - Isaac	40	40	40	48	
36 – Wallace	39	39	39	47	
44 – Cross / Jane					
60 – Healy / Greenwood	39	39	39 39		
37 – Worth	38	38	38	46	
29 – Ward	38	38	38 37		
23 – Bagnall	37	37	37	45	
31(2) - Isaac					
296 – Watson					
297 – Bosma					
298 – Yates	36	36	36 36		
15(3) – Falla	39	35	35	45	
15(2) – Falla	36	35	35	45	
Stratford Village	37	36	36 35		
All other privately- owned residences	35	35	35	45	

- To interpret the locations referred to in Table 4 see the applicable figure(s) in Appendix 5.
- Stratford village is shown on the figure(s) in Appendix 5.

Noise generated by the development is to be measured in accordance with the relevant requirements of the NSW Industrial Noise Policy. Appendix 6 sets out the meteorological conditions under which these criteria apply and the requirements for evaluating compliance with these criteria.

However, these criteria do not apply if the Applicant has a negotiated agreement with the owner/s of the relevant residence or land to generate higher noise levels, and the Applicant has advised the Department in writing of the terms of this agreement.

- 1. The noise criteria in Table 4 in Schedule 3 are to apply to a receiver under all meteorological conditions except under:
  - (a) wind speeds greater than 3 m/s at 10 m above ground level; or
  - (b) temperature inversion conditions between 1.5°C and 3°C/100 m and wind speed greater than 2 m/s at 10 m above ground level; or
  - (c) temperature inversion conditions greater than 3°C/100 m.

## 2.2 EPL Noise Limits – SMC Operations

The noise limits specified in EPL 5161 are consistent with the noise criteria specified in SSD-4966.

## 2.3 Noise Limits at the Nominated Attended Noise Monitoring Locations

The site specific noise limits for the seven nominated attended noise monitoring locations are summarised in **Table 1**.

**Table 1** Noise Limits for the Nominated Noise Monitoring Locations

Locality	Intrusiveness Criteria LAeq(15minute)			Night LA1(1minute) Criterion
	Day	Evening	Night	Night
Atkins <sup>1</sup>	35	35	35	45
Clarke <sup>1,2</sup>	37	37	37	45
Hall	35	35	35	45
Lowrey	35	35	35	45
Pryce Jones <sup>3</sup>	43	43	43	49
Van der Drift	37	36	35	45
Greenwood	35	35	35	45

Note 1: Owned by Stratford Coal Pty Ltd

Note 2: Criteria adopted from Bagnall as a guide only and are not definitive at this location.

Note 3: Land subject to acquisition upon request.

## 2.4 Assessment of Low-frequency Emissions

To address the low-frequency noise assessment issues raised in the 2014 Independent Environmental Audit, as outlined in the VIPAC letter (29N-15-0009-TNT-472681-0, dated 26 February 2015), the following analysis of the operator-attended monitoring data was proposed:



...a full  $L_{Ceq}$  minus  $L_{Aeq}$  spectrum low frequency analysis will be conducted on all noise compliance measurements where the mine noise contribution is deemed to be the dominant noise source. This will be conducted in accordance with the guidance set out in the INP in accordance with the requirements of Development Consent 23-98/99 Schedule 3 Condition 7(a) and Development Consent 39-02-01 Schedule 2 Condition 6.4C(a)(i).

The low-frequency analysis proposed above shall also serve to meet the *Compliance Monitoring* requirement of Section 5(d) of Appendix 6 *Noise Compliance Assessment* of the Stratford Extension Project Development Consent (SSD-4966, dated 29 May 2015), that states:

...the use of an appropriate modifying factor for low frequency noise to be applied during compliance testing at any individual residence if low frequency noise is present (in accordance with the INP) and before comparison with the specified noise levels in the consent.

At all locations weather conditions were either outside of the consented conditions, SMC was not audible and/or significantly below the relevant noise criteria and was therefore low frequency noise has not been addressed further in this report. The results of the operator attended noise measurements are presented in **Section4.** 

# 3 Operational Noise Monitoring Methodology

## 3.1 General Requirements

All acoustic instrumentation employed throughout the monitoring programme has been designed to comply with the requirements of AS IEC 61672.1 – 2004 *Electroacoustics—Sound level meters — Specifications*, AS IEC 61672.2-2004, AS IEC 61672.3-2004 and carried current NATA or manufacturer calibration certificates. Instrument calibration was checked before and after each measurement survey, with the variation in calibrated levels not exceeding  $\pm 0.5$  dBA.

All operator-attended noise measurements were conducted using a one-third octave integrating Brüel & Kjær Type 2250L (s/n 3003389) and Brüel & Kjær Type 2270 (s/n 2697354) together with a Svantek SV30A acoustical calibrator (s/n 39462).



## 3.2 Operator-attended Noise Monitoring Locations

Noise monitoring was conducted in accordance with the requirements of the NMP.

Operator-attended noise measurements were conducted during the day, evening and night-time period for a minimum of 15 minutes per period at each of the seven nominated residential noise monitoring locations. The details of the operator-attended SMC operational noise monitoring locations are contained within **Table 2** and shown generally in **Figure 1**. During the operator-attended noise measurements, the character and relative contribution of ambient noise sources and SMC contributions were determined by observations on site.

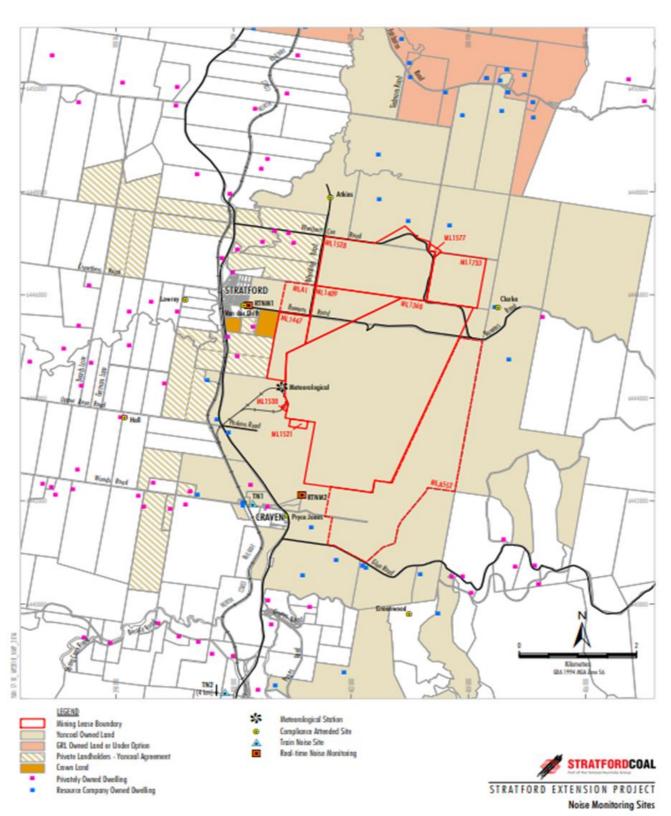
**Table 2** SMC Operational Noise Monitoring Locations

Monitoring Location	Receiver Type	Resident / Owner	Monitoring Location - MGA Zone 56		
			Easting (m)	Northing (m)	
Atkins	Residence	Atkins	401544	6447134	
Clarke	Residence	Clarke	404406	6445783	
Hall	Residence	Hall	398269	6443709	
Lowrey	Residence	Lowrey	399193	6445879	
Pryce Jones	Residence	Pryce Jones	400807	6441846	
Van der Drift	Residence	Van der Drift	400171	6445775	
Greenwood	Residence	Greenwood	402617	6440457	

The objective of the SMC operational operator-attended noise monitoring was to measure the maximum (Lamax) and the Laeq(15minute) noise level contributions at the nearest potentially affected receptors to determine the noise contribution of mining activities associated with SMC operations over a 15 minute measurement period. During the measurement, the operator also quantifies and characterises the overall levels of ambient noise in the area (i.e. Lamax, La1, La10, La90, and Laeq) over the 15 minute measurement interval.

April 2020

**Stratford Mining Complex Attended Noise Monitoring Locations** Figure 1



## 4 Results

## 4.1 Operator-attended Noise Monitoring – SMC Operational Activity

Operator-attended noise measurements were conducted during a day, evening and night period on Wednesday 29 April 2020. Results of the operator-attended noise surveys at residential locations are provided in **Sections 4.1.1** to **4.1.7**.

A summary of the results for the attended noise monitoring are displayed graphically in **Appendix B** showing Lamax, Laeq, and Laeq(<1.25kHz) in **1**-second intervals throughout the monitoring survey.

Ambient noise levels presented include all noise sources such as transport (roads, rail and aircraft), fauna (insects, frogs, birds, and bats), farm animals (cows, bulls), the natural environment (wind, wind in trees), domestic noises, other industrial operations as well as SMC noise emissions.

Weather data during the monitoring period has been obtained from the weather station located on the SMC site.

The tables provide the following information:

- Date and start time, operator and equipment details.
- Monitoring location.
- Wind velocity (m/s) and temperature (°C) at the measurement location.
- Typical maximum (LAmax) and contributed LAeq(15minute) noise levels.



## 4.1.1 Operator-attended Noise Survey Results – 'Atkins"

Results of the operator-attended noise surveys at 'Atkins' are provided in **Table 3**. Monitoring location 'Atkins' represents residential receptors located to the north of the site.

Table 3 Operator-attended Noise Survey Results - 'Atkins'

Period	Date/Start Time/	Primar	Primary Noise Descriptor dBA (15 minute)					Description of Noise Emissions and Typical
	Weather	LAmax	LA1	LA10	LA90	LAeq	LAeq (≤1.25kHz)	Maximum Noise Levels (dBA)
Day	29/04/2020 15:41 26°C 3 m/s NE	48	42	38	34	36	34	Site related noise events:  SMC: Audible Pit operations and dozer 28-34  LAeq(15minute) contribution 32 dBA  Other noise events: Wind Gusts 35-40 Insects 30-33 Aeroplane 30-38 Birdsong 34-48
Evening	29/04/2020 19:38 19°C 0.8 m/s W	51	41	40	38	39	30	Site related noise events:  SMC:Barely Audible  General mining operations 25-36  LAeq(15minute) contribution  30 dBA  Other noise events: Insects/frogs 32-37  Exhaust click 51
Night	29/04/2020 22:52 16°C 0.8 m/s NW	49	44	42	38	40	33	Site related noise events:  SMC: Audible  Pit operations and haul trucks 29-48  LAeq(15minute) contribution 33 dBA  LAmax contribution 48 dBA  LA1min contribution 47 dBA  Other noise events:  Insects/frogs 30-38  Aeroplane 26-29  Exhaust click 49

SMC operations were audible during the day, barely audible during the evening and audible during the night-time operator attended noise surveys at this location. SMC operations generated an LAeq(15minute) noise contribution of 32 dBA during the day, 30 dBA during the evening and 33 dBA during the night-time. During the night-time period, the operation of the pit generated LAmax noise levels of up to 48 dBA and LA1(1minute) of 47 dBA at this monitoring location.



Taking into account the distance between the observed SMC operations and the nearest privately-owned residence, night-time La1(1minute) noise levels were predicted to the residences to the north of the Atkins noise monitoring location. Night-time predicted La1(1minute) noise levels at representative privately owned residences are provided in **Table 4**.

Table 4 Predicted La1(1minute) Noise Levels at the Receivers to the North of 'Atkins'

Receiver Location	LA1(1minute) Noise Level
Measured Noise Level	
Atkins Measurement Location	47 dBA
Predicted Nose Levels	
5 (1) – Bagnall¹	39 dBA
5 (2) – Bagnall¹	39 dBA
9 (2) – Williams <sup>1</sup>	41 dBA
10 - Whatmore & Whatmore <sup>1</sup>	39 dBA

Note 1: Refer Stratford Extension Project EIS

La1(1minute) Night-time noise levels at the nearest privately-owned residences are predicted to be 41 dBA or less. It should be noted that these predicted levels are considered conservative as it takes into account corrections for propagation distance only (i.e. no shielding due to topography or atmospheric absorption). As such SMC operations are considered to be compliant at all receiver located to the north of the Atkins noise monitoring location.

## 4.1.2 Operator-attended Noise Survey Results - 'Clarke'

Results of the operator-attended noise surveys at 'Clarke' are provided in **Table 5**. Monitoring location 'Clarke' represents residential receptors located to the east of the site, and is a SMC owned property. The monitoring results at Clarke are used to determine SMC contributions at the 'Bagnall' residence located further to the east.

Table 5 Operator-attended Noise Survey Results - 'Clarke'

Clarke	Date/Start Time/	Primary Noise Descriptor dBA (15 minute)					Description of Noise Emissions and Typical	
	Weather	LAmax	LA1	LA10	LA90	LAeq	LAeq (≤1.25kHz)	Maximum Noise Levels (dBA)
Day	29/04/2020 16:05 25°C 2.9 m/s NE	66	48	46	43	45	36	Site related noise events:  SMC: Barely Audible in Iulls  Avon north pit operations 25  LAeq(15minute) contribution  25 dBA  Other noise events:  Birdsong 40  Wind Gusts 40-66  Insects 38-44
Evening	29/04/2020 20:03 18°C 0.1 m/s NNW	44	38	35	31	33	25	Site related noise events:  SMC: Inaudible  Other noise events: Insects 26-35 Aeroplane 25-33
Night	29/04/2020 23:24 16°C 0.5 m/s ENE	57	48	45	39	43	42	Site related noise events:  SMC: Audible Pit operations 36-57  LAeq(15minute) contribution 42 dBA  LAmax contribution 52 dBA  LA1min contribution 50 dBA  Other noise events Pen click 57

SMC operations were barely audible during the day, inaudible during the evening and audible during the night-time operator-attended surveys at this location. SMC operations generated an LAeq(15minute) noise contribution of 25 dBA during the day and 42 dBA during the night-time. During the night-time period, the operation of the pit generated LAmax noise levels of up to 52 dBA and LA1(1minute) of 50 dBA at this monitoring location.

Taking into account the distance between the observed SMC operations and the nearest privately-owned residence Bagnall, LAeq(15minute) noise levels of 18 dBA during the daytime, inaudible during the evening and 35 dBA during the night-time survey are predicted at the Bagnall location. SMC operations are also predicted to generate a LA1(1minute) noise level of 43 dBA during the night-time period at this location. This figure is considered conservative as it takes into account corrections for propagation distance only (i.e. no shielding due to topography or atmospheric absorption). As such SMC operations are considered to be compliant at the Bagnall location.

## 4.1.3 Operator-attended Noise Survey Results - 'Hall'

Results of the operator-attended noise surveys at 'Hall' are provided in **Table 6.** Monitoring location 'Hall' represents residential receptors located to the southwest of the site.

Table 6 Operator-attended Noise Survey Results - 'Hall'

Hall	Date/Start Time/	Primar	y Noise I	Descripto	or dBA (1	5 minute	e)	Description of Noise Emissions and Typical
	Weather	LAmax	LA1	LA10	LA90	LAeq	LAeq (≤1.25kHz)	Maximum Noise Levels (dBA)
Day	29/04/2020 16:18 24°C 2.5 m/s NNE	77	61	46	34	51	50	Site related noise events:  SMC: Faintly Audible General mining operations 29-30  LAeq(15minute) contribution 29 dBA  Other noise events: Passby 42-77
Evening	29/04/2020 20:04 18°C 0.1 m/s NNW	50	47	39	32	37	36	Birdsong/insects 35  Site related noise events:  SMC: Audible General mining operations 28-33  LAeq(15minute) contribution 30 dBA  Other noise events: Insects/frogs 32-39 Bats 50
Night	29/04/2020 22:48 16°C 0.4 m/s NW	69	40	36	28	35	34	Site related noise events: SMC: Faintly Audible General mining operations 24-33 LAeq(15minute) contribution 27 dBA LAmax contribution 33 dBA Other noise events: Bats 69 Insects 28

SMC operations were faintly audible during the day, audible during the evening and faintly audible during the night-time operator-attended noise surveys at this location. SMC operations generated LAeq(15minute) contributions of 29 dBA during the day, 30 dBA during the evening and 27 dBA during the night-time. SMC operations generated an LAmax level of 33 dBA during the night-time attended noise survey.

## 4.1.4 Operator-attended Noise Survey Results - 'Lowrey'

Results of the operator-attended noise surveys at 'Lowrey' are provided in **Table 7**. Monitoring location 'Lowrey' represents residential receptors located to the west of the site and west of Bucketts Way.

Table 7 Attended Noise Survey Results - 'Lowrey'

Period	Date/Start Time/	Primar	y Noise I	Descripto	or dBA (1	5 minute	)	Description of Noise Emissions and Typical
	Weather	LAmax	LA1	LA10	LA90	LAeq	LAeq (≤1.25kHz)	Maximum Noise Levels (dBA)
Day	29/04/2020 17:31 21°C 1.6 m/s N	50	45	42	31	39	38	Site related noise events:  SMC: Barely Audible  General mining operations <25  LAeq(15minute) contribution  <25 dBA  Other noise events:  Road traffic 33-40  Birdsong 30-38  Insects 25-32
Evening	29/04/2020 19:10 19°C 1.3 m/s W	52	46	44	37	40	34	Site related noise events:  SMC: Audible  Haul trucks 24-38  LAeq(15minute) contribution 31 dBA  Other noise events:  Road traffic 31-40  Insects/frogs 33-52
Night	29/04/2020 22:24 16°C 0.4 m/s NW	49	43	40	36	38	29	Site related noise events:  SMC: Audible General mining operations 26-34  LAeq(15minute) contribution 29 dBA  LAmax contribution 34 dBA  Other noise events: Insects/frogs 25-49

SMC operations were barely audible during the day and audible during the evening and night-time operatorattended noise surveys at this location. SMC operations generated LAeq(15minute) contributions of <25 dBA during the day, 31 dBA during the evening and 29 dBA during the night-time. SMC operations generated an LAmax level of 34 dBA during the night-time attended noise survey.

## 4.1.5 Operator-attended Noise Survey Results - 'Pryce-Jones'

Results of the operator-attended noise surveys at 'Pryce Jones' are provided in **Table 8.** Monitoring location 'Pryce Jones' represents residential receptors located in Craven to the south of the site.

Table 8 Attended Noise Survey Results – 'Pryce Jones'

Pryce- Jones	Date/Start Time/	Primar	y Noise I	Descripto	or dBA (1	5 minute	e)	Description of Noise Emissions and Typical
Julies	Weather	LAmax	LA1	LA10	LA90	LAeq	LAeq (≤1.25kHz)	Maximum Noise Levels (dBA)
Day	29/04/2020 15:31 26°C 3 m/s NE	72	68	58	37	55	54	Site related noise events:  SMC: Audible  General mining operations and dozers 32-34  LAeq(15minute) contribution 31 dBA  Other noise events: Insects/birds 35-38 Road traffic 52-71
Evening	29/04/2020 19:38 19°C 0.8 m/s W	70	63	47	42	50	48	Site related noise events:  SMC: Audible  General mining operations 33-36  LAeq(15minute) contribution  35 dBA  Other noise events:  Road traffic 59-70  Insects 45
Night	29/04/2020 22:25 16°C 0.4 m/s NW	67	40	44	36	47	44	Site related noise events:  SMC: Audible  General mining operations 32-35  LAeq(15minute) contribution  34 dBA  LAmax contribution 35 dBA  Other noise events:  Insects 35-37  Road traffic 61-67

SMC operations were audible during all periods of the operator-attended noise surveys at this location. SMC operations generated LAeq(15minute) contributions of 31 dBA during the day, 35 dBA during the evening and 34 dBA during the night-time. SMC operations generated an LAmax level of 35 dBA during the night-time attended noise survey.

## 4.1.6 Operator-attended Noise Survey Results – 'Van der Drift'

Results of the operator-attended noise surveys at 'Van der Drift' are provided in Table 9.

Table 9 Attended Noise Survey Results – 'Van der Drift'

Van der	Primary Noise Descriptor dBA (15 minute) Time/						e)	Description of Noise
Drift	Weather	LAmax	LA1	LA10	LA90	LAeq	LAeq (≤1.25kHz)	Emissions and Typical Maximum Noise Levels (dBA)
Day	29/04/2020 16:33 24°C 2.5 m/s NNE	58	48	39	32	38	34	Site related noise events:  SMC: Audible  General mining operations 22-33  LAeq(15minute) contribution 29 dBA  Other noise events: Residents 40-55  Vehicle passby 30-40  Birdsong 35-50
Evening	29/04/2020 20:30 18°C 0.4 m/s NNE	45	37	32	26	30	28	Dogs barking 29-39  Site related noise events:  SMC: Barely Audible  General mining operations 20-26  LAeq(15minute) contribution  <25 dBA
								Other noise events: Birdsong 21-23 Road traffic 28-35
Night	29/04/2020 22:00 17°C 0.4 m/s ENE	43	33	30	26	28	26	Site related noise events:  SMC: Audible  General mining operations 25-27  LAeq(15minute) contribution 26 dBA  LAmax contribution 27 dBA  Other noise events:  Road traffic 24-29  Birds/bats 21-43

SMC operations were audible during the day, barely audible during the evening and audible during the night-time operator-attended noise surveys at this location. SMC operations generated LAeq(15minute) contributions of 29 dBA during the day, <25 dBA during the evening and 26 dBA during the night-time. SMC operations generated an LAmax level of 27 dBA during the night-time attended noise survey.



## 4.1.7 Operator-attended Noise Survey Results – 'Greenwood'

Results of the operator-attended noise surveys at 'Greenwood' are provided in **Table 10**.

Table 10 Attended Noise Survey Results – 'Greenwood'

Greenwood	Date/Start Time/	Primar	y Noise	e Descrip	tor dBA	<b>(</b> 15 minu	ite)	Description of Noise Emissions and Typical
	Weather	LAmax	LA1	LA10	LA90	LAeq	LAeq (≤1.25kHz)	Maximum Noise Levels (dBA)
Day	29/04/2020 15:53 26°C 3.8 m/s NE	74	45	37	34	41	33	Site related noise events:  SMC: Audible  General mining operations 31-33  LAeq(15minute) contribution 32 dBA  Other noise events: Insects/birds 34-36
Evening	29/04/2020 19:11 19°C 1.3 m/s W	54	44	41	35	39	27	Site related noise events:  SMC: Faintly Audible  General mining operations 25  LAeq(15minute) contribution 25 dBA  Other noise events: Insects/frogs 35  Birds 54
Night	29/04/2020 22:00 17°C 0.4 m/s ENE	55	54	54	34	51	26	Site related noise events:  SMC: Faintly Audible  General mining operations 25-26  LAeq(15minute) contribution  25 dBA  LAmax contribution 26 dBA  Other noise events:  Insects/frogs 33-36  Bird 55

SMC operations were audible during the day and faintly audible during the evening and night-time operator-attended noise surveys at this location. SMC operations generated LAeq(15minute) noise levels of 32 dBA, 25 dBA and 25 dBA. SMC operations generated an LAmax noise level of 26 dBA during the night-time attended noise survey.



# **4.2 RTNM Verification Monitoring**

Results of the operator-attended noise surveys at 'RTNM1' and 'RTNM2' are provided in **Table 11**.

**Table 11 Attended Noise Survey Results – Real Time Noise Monitoring Locations** 

Location	Date/Start Time/	Primar	y Noise [	Descripto	r dBA (15	5 minute)	)	Description of Noise
Period	Weather	LAmax	LA1	LA10	LA90	LAeq	LAeq (≤1.25kHz)	Emissions and Typical Maximum Noise Levels (dBA)
RTNM1	29/04/2020 17:02 23°C 2.6 m/s N	55	46	41	31	37	33	Site related noise events:  SMC: Audible  General mining operations 28-35  LAeq(15minute) contribution 32 dBA  Other noise events:  Traffic 24-26  Birdsong 37-52
RTNM2	29/04/2020 16:45 23°C 2.6 m/s N	57	47	43	38	41	40	Site related noise events:  SMC: Audible  General mining operations 37-41  LAeq(15minute) contribution  38 dBA  Other noise events:  Birds/insects 34-41  Road traffic 36-40

# **5** Performance Assessment

Results of the operator-attended noise measurements compared with the relevant noise criteria contained in the SMC Development Consent are given in **Table 12**.

**Table 12 Performance Assessment - Operations** 

	Estimated SMC LAeq(15minute) Noise Level dBA <sup>1</sup>			Noise Cr dBA	iteria LAeq	(15minute)	Compliance		
	Day	Eve	Night	Day	Eve	Night	Day	Eve	Night
Atkins	32	30	33	35	35	35	N/A <sup>5</sup>	N/A <sup>5</sup>	N/A <sup>5</sup>
5 (1) – Bagnall	_6	_6	_6	35	35	35	Yes	Yes	Yes
5 (2) – Bagnall	_6	_6	_6	35	35	35	Yes	Yes	Yes
9 (2) – Williams	_6	_6	_6	35	35	35	Yes	Yes	Yes
10 - Whatmore & Whatmore	_6	_6	_6	35	35	35	Yes	Yes	Yes
Clarke <sup>2</sup>	25	I/A	42	37	37	37	N/A <sup>5</sup>	N/A <sup>5</sup>	N/A <sup>5</sup>
Bagnall <sup>3</sup>	18	I/A	35	37	37	37	Yes	Yes	Yes
Hall	29	30	27	35	35	35	Yes	Yes	Yes
Lowrey	<25	31	29	35	35	35	Yes	Yes	Yes



	Estimated SMC LAeq(15minute) Noise Level dBA <sup>1</sup>			Noise Cr dBA	iteria LAeq	(15minute)	Compliance		
	Day	Eve	Night	Day	Eve	Night	Day	Eve	Night
Pryce Jones	31	35	34	43	43	43	Yes	Yes	Yes
Van der Drift	29	<25	26	37	36	35	Yes	Yes	Yes
Greenwood	32	25	25	35	35	35	Yes	Yes	Yes

Note 1: I/A = Inaudible.

Note 2: Owned by Stratford Coal Pty Ltd. Criteria adopted from Bagnall.

Note 3: Modelled result.

Note 4: Not assessed due to non-compliant weather conditions.

Note 5: Criteria adopted as a guide only

Note 6: Not modelled. Compliance achieved at Atkins therefore noise levels would comply at this receiver.

Results presented in **Table 12** indicate that SMC operations during the operator-attended noise monitoring at all privately owned locations under applicable weather conditions were compliant with the relevant Development Consent conditions.

# **6** Sleep Disturbance

Results of the night period sleep disturbance measurements compared with the relevant noise criteria contained in the Development Consent are given in

Table 13 Performance Assessment – Sleep Disturbance

Location	SMC LA1(1minute) Contribution	Noise Criteria LA1(1minute)	Compliance
Atkins	47	45	N/A <sup>3</sup>
Predicted Levels at Nearest Pri	vately-Owned Residence		
5 (1) – Bagnall	39 <sup>3</sup>	45	Yes
5 (2) – Bagnall	39 <sup>3</sup>	45	Yes
9 (2) – Williams	41 <sup>3</sup>	45	Yes
10 - Whatmore & Whatmore	39 <sup>3</sup>	45	Yes
Clarke <sup>2</sup>	52	45	N/A <sup>3</sup>
Bagnall	43	45	Yes
Hall	33	45	Yes
Lowrey	34	45	Yes
Pryce Jones	35	49	Yes
Van der Drift	27	45	Yes
Greenwood	26	45	Yes

Note 1: I/A = Inaudible.

Note 2: Owned by Stratford Coal Pty Ltd. Criteria adopted from Bagnall.

Note 3: Modelled result.

Note 4: Not assessed due to non-compliant weather conditions.

Note 5: Criteria adopted as a guide only

**Table 12** indicate that SMC operations during the night-time operator-attended noise monitoring at all privately owned locations under applicable weather conditions were compliant with the relevant Development Consent conditions.

## 7 Conclusion

SLR was engaged by Stratford Coal Pty Limited to conduct monthly noise monitoring for the Stratford Mining Complex (SMC) operations guided by the requirements of the *Stratford Mining Complex Noise Management Plan* (NMP), Document No. NMP-R03-A, dated 17 June 2019.

Operator-attended noise monitoring was conducted at seven residential receiver locations commencing Wednesday 29 April 2020 in order to determine the noise performance of the SMC operations against the Development Consent conditions.

Based on the measured SMC noise contribution, compliance with the relevant operational noise criteria was achieved at all noise monitoring locations during the day, evening and night monitoring periods.

Based on the measured SMC noise contribution, compliance with the relevant sleep disturbance noise criteria was achieved at all privately owned noise monitoring locations during the night-time noise monitoring period under applicable weather conditions.



# **APPENDIX A**

Acoustic Terminology

#### 1. Sound Level or Noise Level

The terms 'sound' and 'noise' are almost interchangeable, except that 'noise' often refers to unwanted sound.

Sound (or noise) consists of minute fluctuations in atmospheric pressure. The human ear responds to changes in sound pressure over a very wide range with the loudest sound pressure to which the human ear can respond being ten million times greater than the softest. The decibel (abbreviated as dB) scale reduces this ratio to a more manageable size by the use of logarithms.

The symbols SPL, L or LP are commonly used to represent Sound Pressure Level. The symbol LA represents Aweighted Sound Pressure Level. The standard reference unit for Sound Pressure Levels expressed in decibels is 2 x  $10^{-5}$  Pa.

### 2. 'A' Weighted Sound Pressure Level

The overall level of a sound is usually expressed in terms of dBA, which is measured using a sound level meter with an 'A-weighting' filter. This is an electronic filter having a frequency response corresponding approximately to that of human hearing.

People's hearing is most sensitive to sounds at mid frequencies (500 Hz to 4,000 Hz), and less sensitive at lower and higher frequencies. Different sources having the same dBA level generally sound about equally loud.

A change of 1 dB or 2 dB in the level of a sound is difficult for most people to detect, whilst a 3 dB to 5 dB change corresponds to a small but noticeable change in loudness. A 10 dB change corresponds to an approximate doubling or halving in loudness. The table below lists examples of typical noise levels.

Sound Pressure Level (dBA)	Typical Source	Subjective Evaluation
130	Threshold of pain	Intolerable
120	Heavy rock concert	Extremely
110	Grinding on steel	noisy
100	Loud car horn at 3 m	Very noisy
90	Construction site with pneumatic hammering	
80	Kerbside of busy street	Loud
70	Loud radio or television	
60	Department store	Moderate to
50	General Office	quiet
40	Inside private office	Quiet to
30	Inside bedroom	very quiet
20	Recording studio	Almost silent

Other weightings (eg B, C and D) are less commonly used than A-weighting. Sound Levels measured without any weighting are referred to as 'linear', and the units are expressed as dB(lin) or dB.

#### 3. Sound Power Level

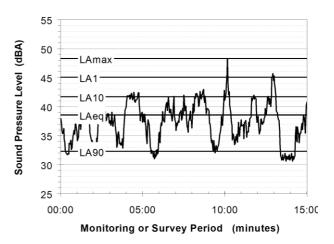
The Sound Power of a source is the rate at which it emits acoustic energy. As with Sound Pressure Levels, Sound Power Levels are expressed in decibel units (dB or dBA), but may be identified by the symbols SWL or LW, or by the reference unit  $10^{-12}$  W.

The relationship between Sound Power and Sound Pressure is similar to the effect of an electric radiator, which is characterised by a power rating but has an effect on the surrounding environment that can be measured in terms of a different parameter, temperature.

#### 4. Statistical Noise Levels

Sounds that vary in level over time, such as road traffic noise and most community noise, are commonly described in terms of the statistical exceedance levels LAN, where LAN is the Aweighted sound pressure level exceeded for N% of a given measurement period. For example, the LA1 is the noise level exceeded for 1% of the time, LA10 the noise exceeded for 10% of the time, and so on.

The following figure presents a hypothetical 15 minute noise survey, illustrating various common statistical indices of interest.



Of particular relevance, are:

LA1 The noise level exceeded for 1% of the 15 minute interval.

LA10 The noise level exceeded for 10% of the 15 minute interval. This is commonly referred to as the average maximum noise level.

LA90 The noise level exceeded for 90% of the sample period. This noise level is described as the average minimum background sound level (in the absence of the source under consideration), or simply the background level.

LAeq The A-weighted equivalent noise level (basically, the average noise level). It is defined as the steady sound level that contains the same amount of acoustical energy as the corresponding time-varying sound.

### 5. Frequency Analysis

Frequency analysis is the process used to examine the tones (or frequency components) which make up the overall noise or vibration signal.

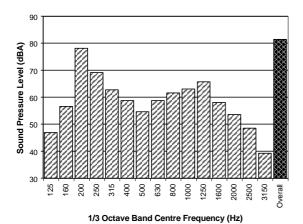
The units for frequency are Hertz (Hz), which represent the number of cycles per second.

Frequency analysis can be in:

- Octave bands (where the centre frequency and width of each band is double the previous band)
- 1/3 octave bands (three bands in each octave band)
- Narrow band (where the spectrum is divided into 400 or more bands of equal width)



The following figure shows a 1/3 octave band frequency analysis where the noise is dominated by the 200 Hz band. Note that the indicated level of each individual band is less than the overall level, which is the logarithmic sum of the bands.



### 6. Annoying Noise (Special Audible Characteristics)

A louder noise will generally be more annoying to nearby receivers than a quieter one. However, noise is often also found to be more annoying and result in larger impacts where the following characteristics are apparent:

- Tonality tonal noise contains one or more prominent tones (ie differences in distinct frequency components between adjoining octave or 1/3 octave bands), and is normally regarded as more annoying than 'broad band' noise.
- Impulsiveness an impulsive noise is characterised by one or more short sharp peaks in the time domain, such as occurs during hammering.
- Intermittency intermittent noise varies in level with the change in level being clearly audible. An example would include mechanical plant cycling on and off.
- Low Frequency Noise low frequency noise contains significant energy in the lower frequency bands, which are typically taken to be in the 10 to 160 Hz region.



# **APPENDIX B**

**Operator Attended Noise Survey Charts** 

Figure B1 – Day Period – 'Atkins' Operator Attended Noise Survey Results

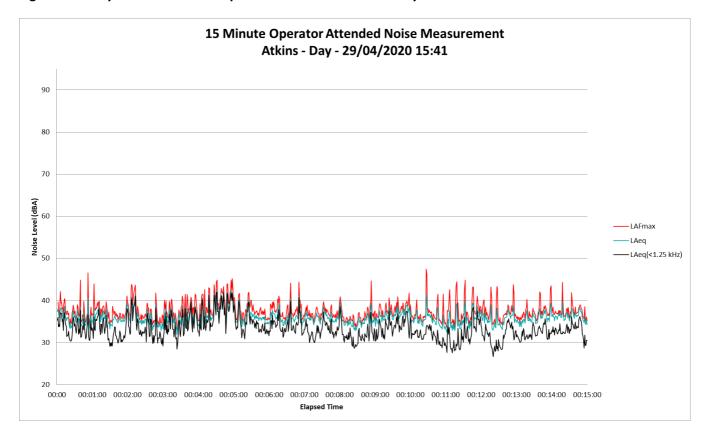


Figure B2 – Evening Period – 'Atkins' Operator Attended Noise Survey Results

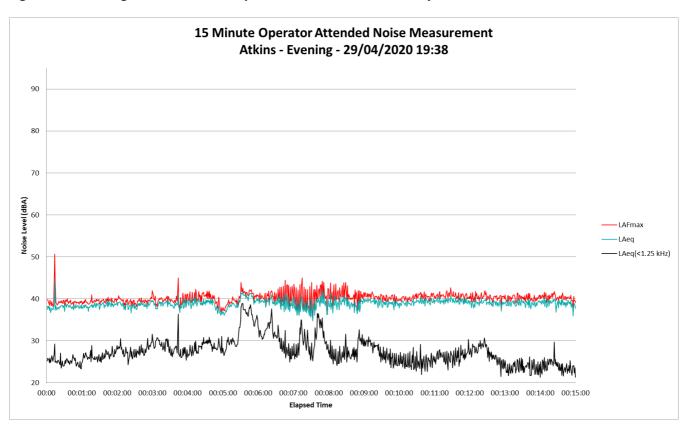


Figure B3 – Night Period – 'Atkins' Operator Attended Noise Survey Results

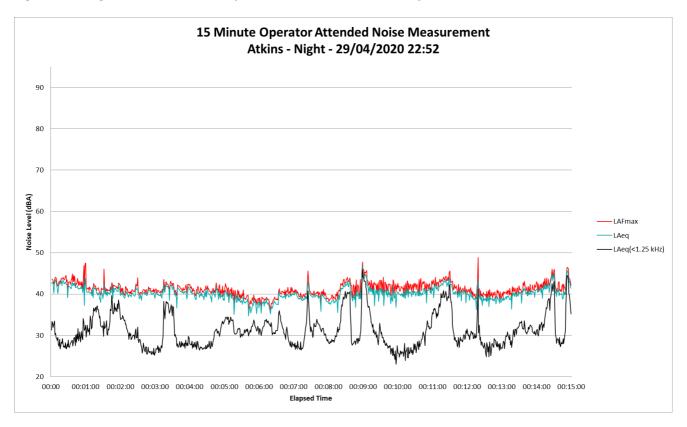


Figure B4 - Day Period - 'Clarke' Operator Attended Noise Survey Results

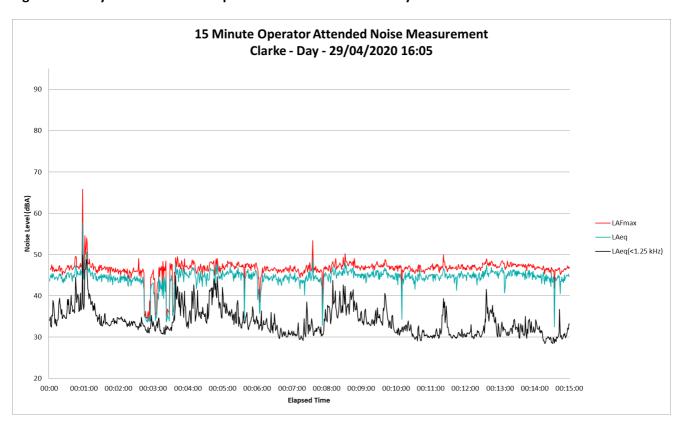


Figure B5 – Evening Period – 'Clarke' Operator Attended Noise Survey Results

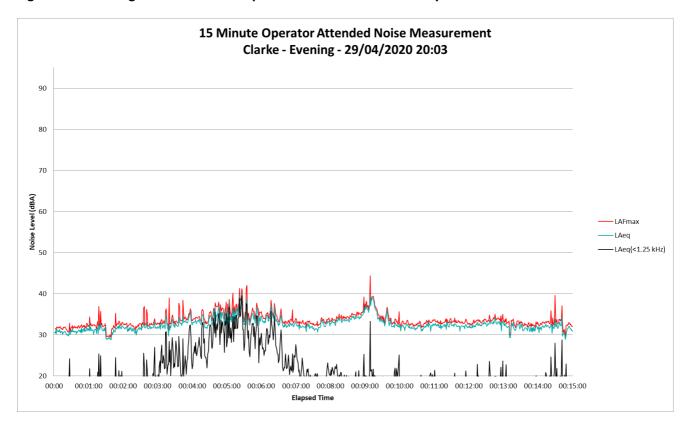


Figure B6 – Night Period – 'Clarke' Operator Attended Noise Survey Results

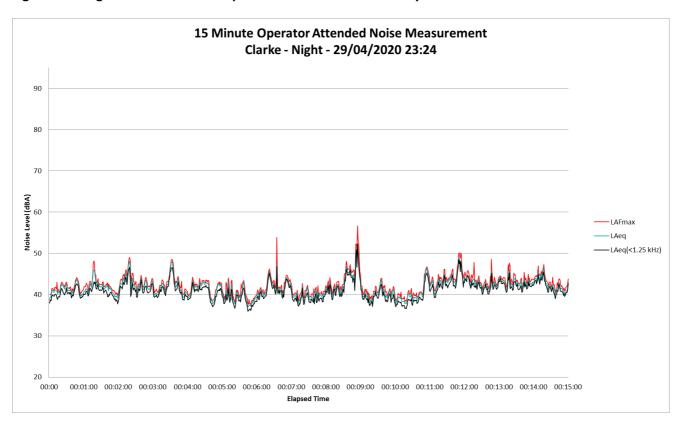


Figure B7 - Day Period - 'Hall' Operator Attended Noise Survey Results

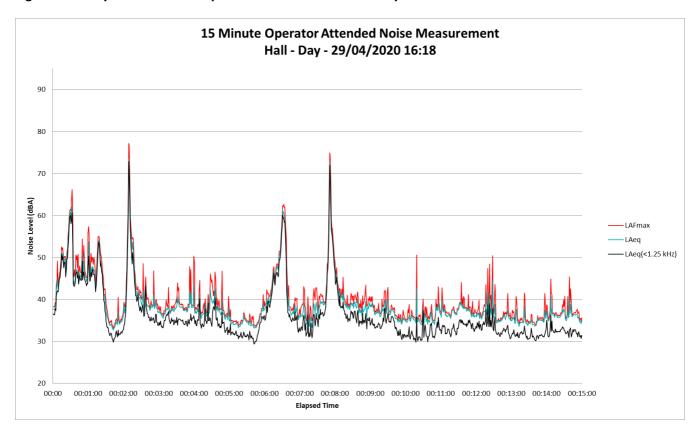


Figure B8 - Evening Period - 'Hall' Operator Attended Noise Survey Results

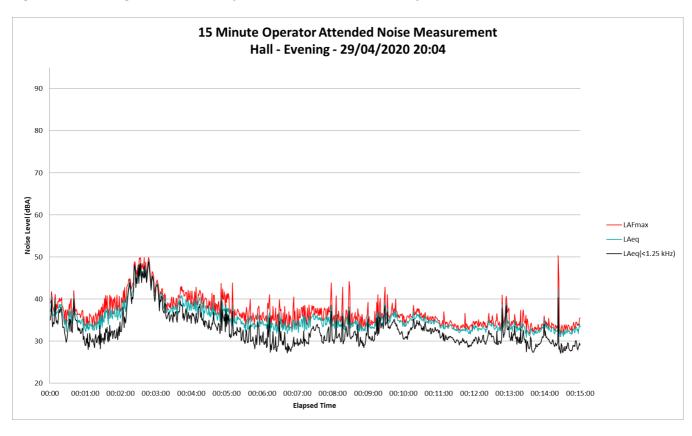


Figure B9 – Night Period – 'Hall' Operator Attended Noise Survey Results

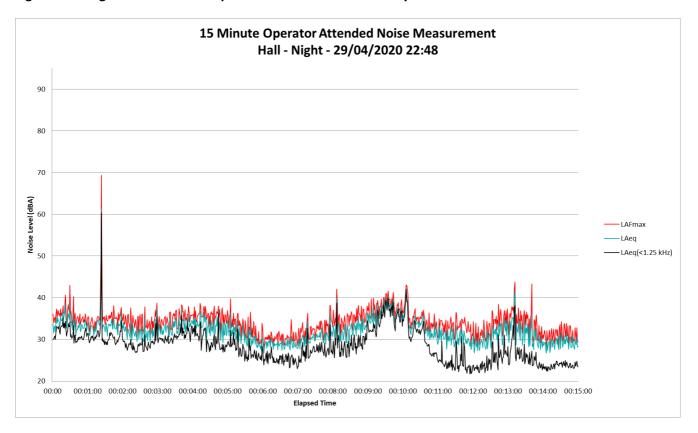


Figure B10 - Day Period - 'Lowrey' Operator Attended Noise Survey Results

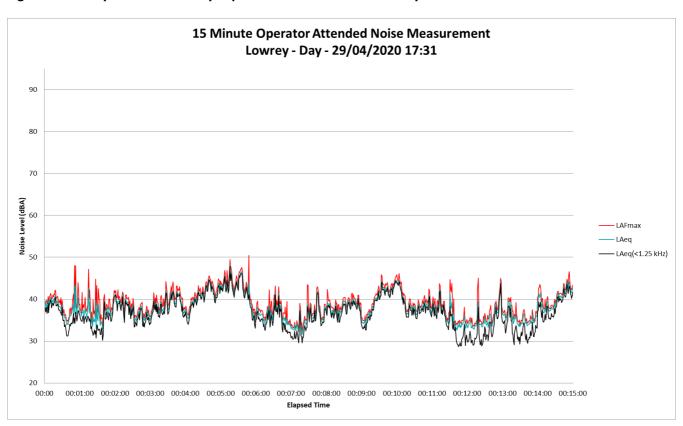


Figure B11 – Evening Period – 'Lowrey' Operator Attended Noise Survey Results

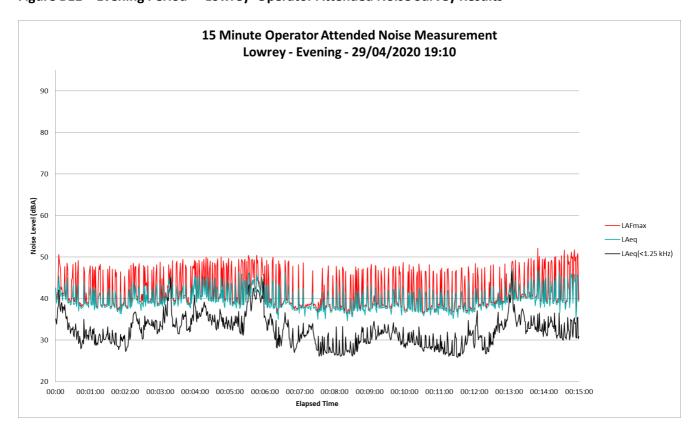


Figure B12 - Night Period - 'Lowrey' Operator Attended Noise Survey Results

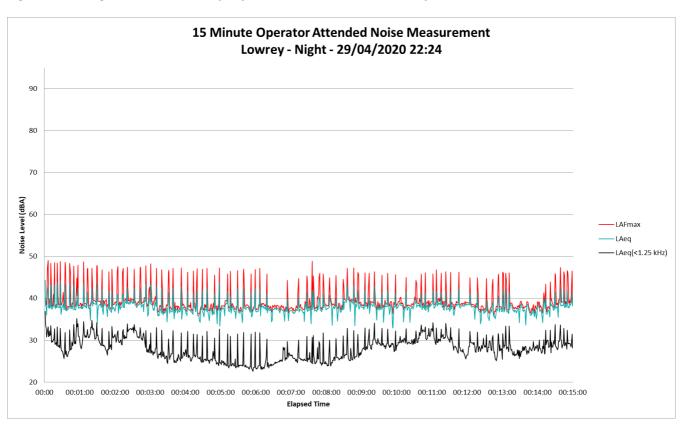


Figure B13 - Day Period - 'Pryce Jones' Operator Attended Noise Survey Results

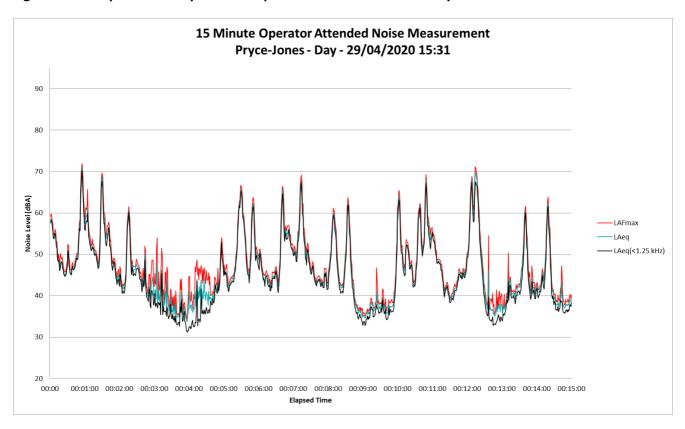


Figure B14 – Evening Period – 'Pryce Jones' Operator Attended Noise Survey Results

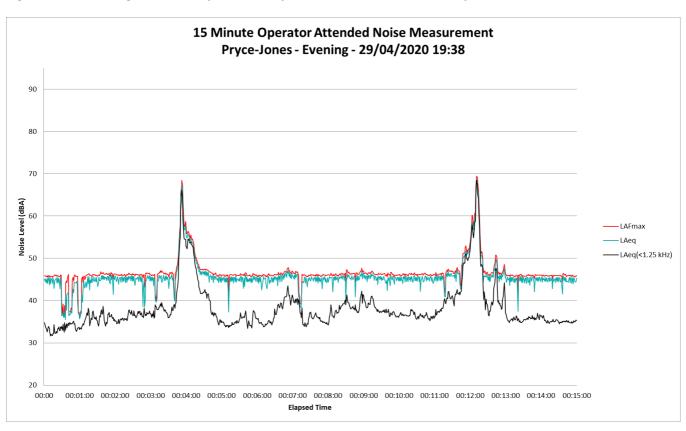


Figure B15 - Night Period - 'Pryce Jones' Operator Attended Noise Survey Results

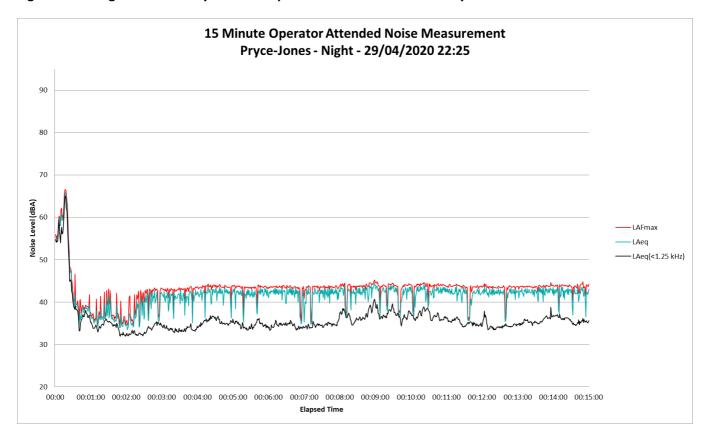


Figure B16 – Day Period – 'Van der Drift' Operator Attended Noise Survey Results

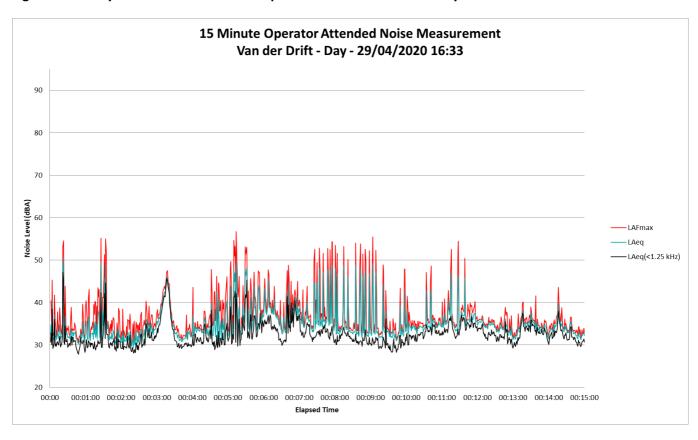


Figure B17 – Evening Period – 'Van der Drift' Operator Attended Noise Survey Results

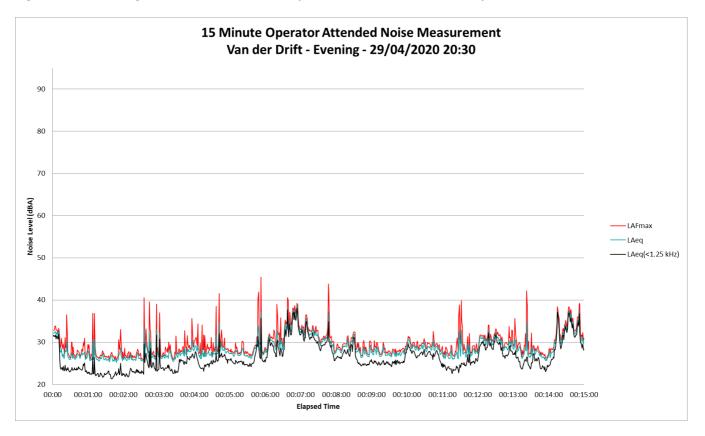


Figure B18 - Night Period - 'Van der Drift' Operator Attended Noise Survey Results

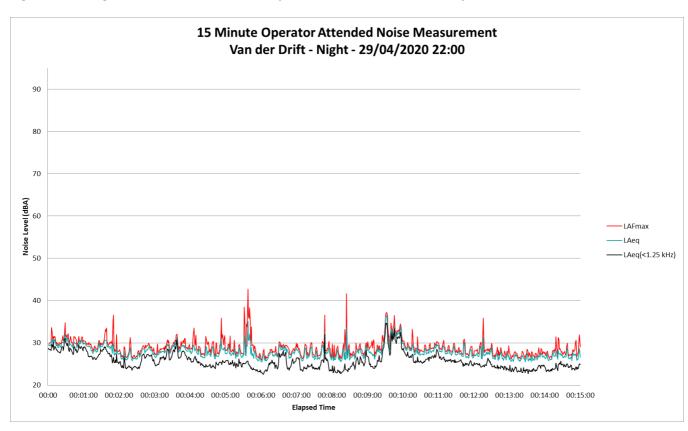


Figure B19 - Day Period - 'Greenwood' Operator Attended Noise Survey Results

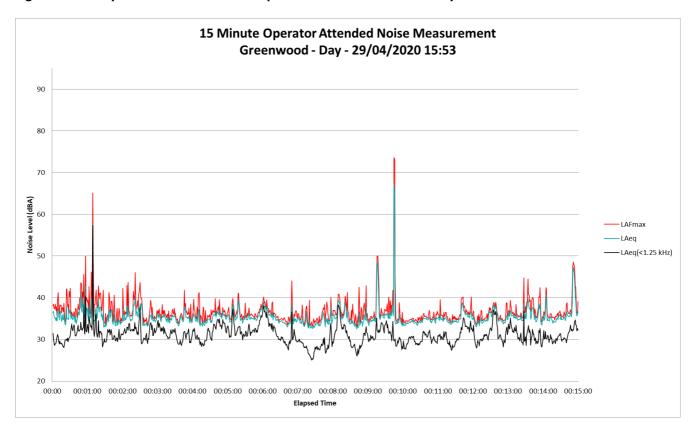


Figure B20 - Evening Period - 'Greenwood' Operator Attended Noise Survey Results

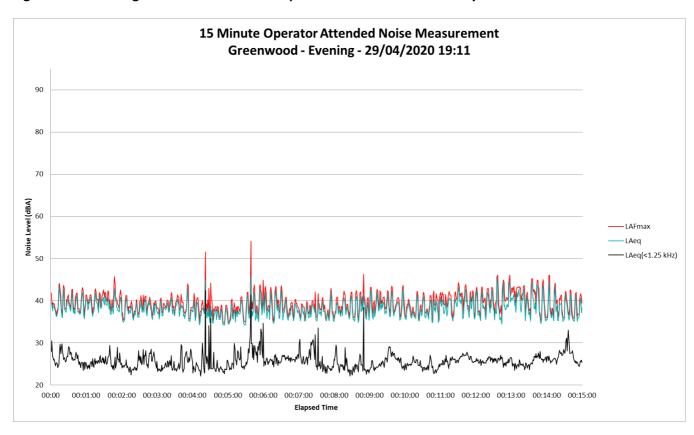


Figure B21 - Night Period - 'Greenwood' Operator Attended Noise Survey Results

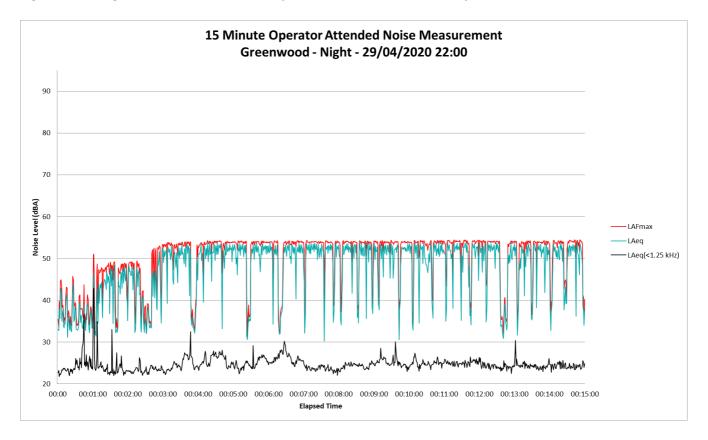


Figure B22 - RTNM 1 - Operator Attended Noise Survey Results

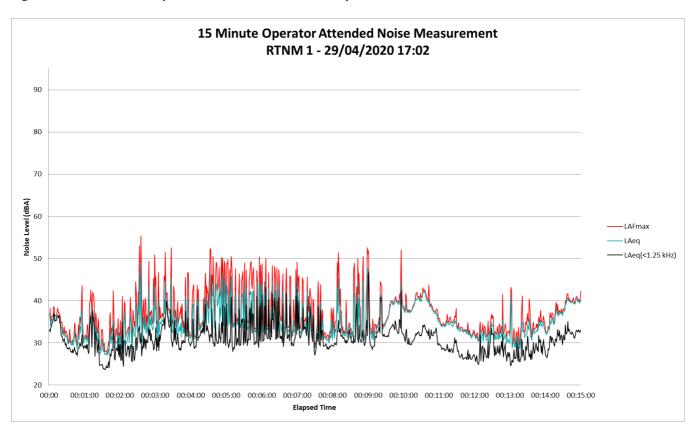
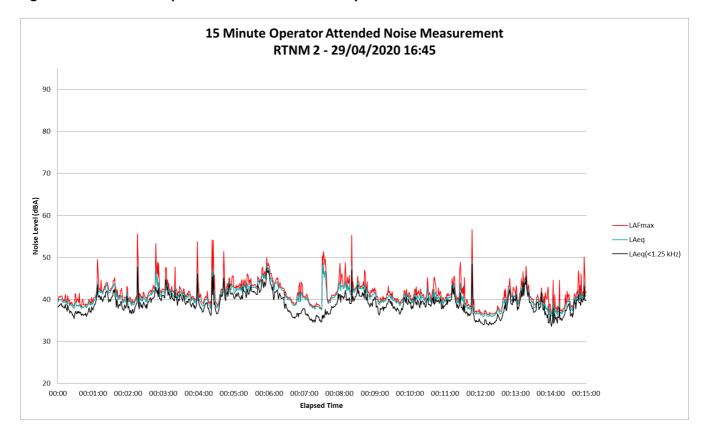


Figure B23 – RTNM 2 – Operator Attended Noise Survey Results



## **ASIA PACIFIC OFFICES**

#### **BRISBANE**

Level 2, 15 Astor Terrace Spring Hill QLD 4000

Australia

T: +61 7 3858 4800 F: +61 7 3858 4801

### **MACKAY**

21 River Street Mackay QLD 4740

Australia

T: +61 7 3181 3300

#### **SYDNEY**

Tenancy 202 Submarine School Sub Base Platypus 120 High Street

North Sydney NSW 2060

Australia

T: +61 2 9427 8100 F: +61 2 9427 8200

## **AUCKLAND**

68 Beach Road Auckland 1010 New Zealand T: 0800 757 695

#### **CANBERRA**

GPO 410

Canberra ACT 2600

Australia

T: +61 2 6287 0800 F: +61 2 9427 8200

### **MELBOURNE**

Level 11, 176 Wellington Parade East Melbourne VIC 3002

Australia

T: +61 3 9249 9400 F: +61 3 9249 9499

#### **TOWNSVILLE**

12 Cannan Street South Townsville QLD 4810

Australia

T: +61 7 4722 8000 F: +61 7 4722 8001

#### **NELSON**

6/A Cambridge Street Richmond, Nelson 7020

New Zealand T: +64 274 898 628

#### **DARWIN**

Unit 5, 21 Parap Road Parap NT 0820 Australia

T: +61 8 8998 0100 F: +61 8 9370 0101

### **NEWCASTLE**

10 Kings Road

New Lambton NSW 2305

Australia

T: +61 2 4037 3200 F: +61 2 4037 3201

#### WOLLONGONG

Level 1, The Central Building UoW Innovation Campus North Wollongong NSW 2500

Australia

T: +61 404 939 922

#### **GOLD COAST**

Level 2, 194 Varsity Parade Varsity Lakes QLD 4227

Australia

M: +61 438 763 516

### **PERTH**

Ground Floor, 503 Murray Street

Perth WA 6000 Australia

T: +61 8 9422 5900

F: +61 8 9422 5901

