STRATFORD MINING COMPLEX

Monthly Compliance Noise Monitoring January 2020

Prepared for:

Stratford Coal Pty Ltd PO Box 168 GLOUCESTER NSW 2422

SLR

SLR Ref: 630.11771-R26 Version No: -v1.0 April 2020

PREPARED BY

SLR Consulting Australia Pty Ltd ABN 29 001 584 612 10 Kings Road New Lambton NSW 2305 Australia (PO Box 447 New Lambton NSW 2305) T: +61 2 4037 3200 E: newcastleau@slrconsulting.com www.slrconsulting.com

BASIS OF REPORT

This report has been prepared by SLR Consulting Australia Pty Ltd (SLR) with all reasonable skill, care and diligence, and taking account of the timescale and resources allocated to it by agreement with Stratford Coal Pty Ltd (the Client). Information reported herein is based on the interpretation of data collected, which has been accepted in good faith as being accurate and valid.

This report is for the exclusive use of the Client. No warranties or guarantees are expressed or should be inferred by any third parties. This report may not be relied upon by other parties without written consent from SLR.

SLR disclaims any responsibility to the Client and others in respect of any matters outside the agreed scope of the work.

DOCUMENT CONTROL

Reference	Date	Prepared	Checked	Authorised
630.11771-R25-v1.0	7 April 2020	Jordan Murray	Martin Davenport	Martin Davenport

CONTENTS

1	INTRODUCTION	5
2	SMC NOISE CRITERIA	1
2.1	Project Approval Schedule 3 Environmental Performance Conditions	1
2.2	EPL Noise Limits – SMC Operations	3
2.3	Noise Limits at the Nominated Attended Noise Monitoring Locations	3
2.4	Assessment of Low-frequency Emissions	3
3	OPERATIONAL NOISE MONITORING METHODOLOGY	4
3.1	General Requirements	4
3.2	Operator-attended Noise Monitoring Locations	5
4	RESULTS	7
4.1	Operator-attended Noise Monitoring - SMC Operational Activity	7
4.1.1	Operator-attended Noise Survey Results – 'Atkins'	8
4.1.2	Operator-attended Noise Survey Results - 'Clarke'	9
4.1.3	Operator-attended Noise Survey Results - 'Hall' 1	10
4.1.4	Operator-attended Noise Survey Results - 'Lowrey' 1	1
4.1.5	Operator-attended Noise Survey Results - 'Pryce-Jones' 1	12
4.1.6	Operator-attended Noise Survey Results – 'Van der Drift' 1	13
4.1.7	Operator-attended Noise Survey Results – 'Greenwood' 1	14
4.2	RTNM Verification Monitoring1	.4
5	PERFORMANCE ASSESSMENT 1	.5
5.1	Operations1	.5
5.2	Sleep Disturbance1	.5
6	CONCLUSION1	.6

DOCUMENT REFERENCES

TABLES

Table 1	Noise Limits for the Nominated Noise Monitoring Locations	3
Table 2	SMC Operational Noise Monitoring Locations	5
Table 3	Operator-attended Noise Survey Results - 'Atkins'	8
Table 4	Operator-attended Noise Survey Results - 'Clarke'	9
Table 5	Operator-attended Noise Survey Results - 'Hall'	10
Table 6	Attended Noise Survey Results - 'Lowrey'	11
Table 7	Attended Noise Survey Results – 'Pryce Jones'	12
Table 8	Attended Noise Survey Results – 'Van der Drift'	13
Table 9	Attended Noise Survey Results – 'Greenwood'	14

CONTENTS

Table 10	Attended Noise Survey Results - Real Time Noise Monitoring Locations	. 14
Table 11	Performance Assessment – Operations	. 15
Table 12	Performance Assessment – Sleep Disturbance	. 16

FIGURES

Figure 1	Stratford Mining Complex Attended	Noise Monitoring Locations	.6
		0	

APPENDICES

Appendix A Acoustic Terminology Appendix B Operator Attended Noise Survey Charts

1 Introduction

Stratford Coal Pty Limited (SCPL), a wholly owned subsidiary of Yancoal Australia Limited (Yancoal), has commissioned SLR Consulting Australia Pty Ltd (SLR) to conduct monthly noise monitoring for the Stratford Mining Complex (SMC) operations guided by the requirements of the *Stratford Mining Complex (Stratford Extension Project) Noise Management Plan* (NMP), Document No. NMP-R03-A, dated 17 June 2019. This report presents the results and findings from the operator-attended noise surveys conducted between Wednesday 29 January 2020 and Thursday 30 January 2020.

It is understood that the SMC collectively comprises the Bowens Road North Open Cut (BRNOC), Avon North Open Cut, Stratford East Open Cut, Roseville West Open Cut and the associated coal processing and handling facilities. Run-of-mine (ROM) coal from the SCM is processed then loaded and railed on the North Coast Railway to the port of Newcastle.

The objectives of the noise monitoring programme for this operating period were as follows:

- Conduct three rounds of external operator-attended noise measurements at the seven nominated locations, representative of receivers in the area surrounding the SMC. The seven nominated external operator-attended noise measurement locations are:
 - Atkins Off Wenhams Cox Road, Stratford
 - Clarke Off Wenhams Cox Road, Stratford
 - Hall Upper Avon Road
 - Lowrey Off Crowthers Road, Stratford
 - Pryce Jones The Bucketts Way, Craven
 - Van der Drift Wood Street. Stratford
 - Greenwood Off Glen Road, Craven

Noise monitoring will occur for a day, evening and night period. The day, evening and night periods being those defined in the NSW *Industrial Noise Policy* (EPA 2000).

- The operator will quantify and characterise the maximum (LAmax) and the intrusive (LAeq and LCeq) noise level contributions from SMC operations over a 15 minute measurement period. In addition, the operator will quantify and characterise the overall levels of ambient noise (i.e. LAmax, LA1, LA10, LA50, LA90, and LAeq) over the 15 minute measurement interval.
- Assess the noise emissions of SMC and determine compliance with respect to the limits contained in the NMP.

In addition to monthly noise monitoring at the nominated residential receivers, the NMP requires quarterly noise monitoring of rail activity and verification monitoring of the Real Time Noise Monitor (RTNM) network.

The following report uses specialist acoustic terminology. An explanation of common terms is provided in **Appendix A**.

2 SMC Noise Criteria

The figures presented in this Section are extracts from the *Stratford Extension Project* (SSD-4966) Development Consent dated 29 May 2015.

2.1 **Project Approval Schedule 3 Environmental Performance Conditions**

ACQUISITION UPON REQUEST

1. Upon receiving a written request for acquisition from an owner of the land listed in Table 1, the Applicant shall acquire the land in accordance with the procedures in conditions 5-6 of Schedule 4.

Table 1: Land subject to acquisition upon request

Proper	ty ID
40/51/Cr1 – L. Blanch	42 – D. Blanch
Cr7 – Pryce-Jones	Cr 2 – Boorer

Note: To interpret the location referred to in Table 1 see the applicable figure in Appendix 5.

However, the obligation to acquire a property does not apply if the Applicant has a negotiated agreement with the owner/s of the relevant land that sets aside acquisition under the terms of this consent, and the Applicant has advised the Department in writing of the terms of this agreement.

ADDITIONAL MITIGATION UPON REQUEST

2. Upon receiving a written request from the owner of any residence on the land listed in Tables 1 and 2, the Applicant shall implement additional noise mitigation measures (such as double glazing, insulation, and/or air conditioning) at the residence in consultation with the owner. These measures must be reasonable and feasible and directed towards reducing the noise impacts of the development on the residence.

If within 3 months of receiving this request from the owner, the Applicant and the owner cannot agree on the measures to be implemented, or there is a dispute about the implementation of these measures, then either party may refer the matter to the Secretary for resolution.

Table 2: Land subject to additional noise mitigation upon request

Property ID	Property ID
31(1) – Isaac	60 – Healy / Greenwood
44 – Cross / Jane	36 – Wallace
37 – Worth	29 – Ward
15(3) – Falla	

Note: To interpret the locations referred to in Table 2 see the applicable figure in Appendix 5.

However, the obligation to implement noise mitigation measures does not apply if the Applicant has a negotiated agreement with the owner/s of the relevant residence or land that sets aside noise mitigation measures under the terms of this consent, and the Applicant has advised the Department in writing of the terms of this agreement.



NOISE

Hours of Operation

The Applicant shall comply with the operating hours in Table 3. 3.

Table 3: Operating hours

Activity	Operating Hours
 Open cut mining operations in the Bowens Road North and Roseville West Extension pits Recovery and transport of CHPP rejects for re-processing Construction of the noise mitigation bunds on the western side of the Avon North, Roseville West Extension and Stratford East pits 	7 am to 6 pm, 7 days per week
 Open cut mining operations in the Avon North and Stratford East pits Coal processing, loading and dispatch of product coal trains 	24 hours a day, 7 days per
Maintenance activities	week

Noise Criteria

The Applicant shall ensure that the noise generated by the development does not exceed the criteria in Table 4 at any residence on privately-owned land. 4

Land	Day L _{Aeq(15 min)}	Evening L _{Aeq(15 min)}	Night L _{Aeq(15 min)}	Night L _{A1 (1 min)}
40/51/Cr1 – L. Blanch	43	43	43	50
Cr7 – Pryce-Jones	43	43	43	49
42 – D. Blanch	42	42	42	50
Cr 2 – Boorer	41	41	41	49
31(1) – Isaac	<mark>4</mark> 0	40	40	48
36 – Wallace	39	39	39	47
44 – Cross / Jane				
60 – Healy / Greenwood	39	39	39	45
37 – Worth	38	38	38	46
29 – Ward	38	38	37	45
23 – Bagnall	37	37	37	45
31(2) – Isaac				
296 – Watson				
297 – Bosma				
298 – Yates	36	36	36	45
15(3) – Falla	39	35	35	45
15(2) – Falla	36	35	35	45
Stratford Village	37	36	35	<mark>4</mark> 5
All other privately- owned residences	35	35	35	45

To interpret the locations referred to in Table 4 see the applicable figure(s) in Appendix 5. Stratford village is shown on the figure(s) in Appendix 5.

Noise generated by the development is to be measured in accordance with the relevant requirements of the *NSW Industrial Noise Policy*. Appendix 6 sets out the meteorological conditions under which these criteria apply and the requirements for evaluating compliance with these criteria.

However, these criteria do not apply if the Applicant has a negotiated agreement with the owner/s of the relevant residence or land to generate higher noise levels, and the Applicant has advised the Department in writing of the terms of this agreement.

- 1. The noise criteria in Table 4 in Schedule 3 are to apply to a receiver under all meteorological conditions except under:
 - (a) wind speeds greater than 3 m/s at 10 m above ground level; or
 - (b) temperature inversion conditions between 1.5°C and 3°C/100 m and wind speed greater than 2 m/s at 10 m above ground level; or
 - (c) temperature inversion conditions greater than 3°C/100 m.

2.2 EPL Noise Limits – SMC Operations

The noise limits specified in EPL 5161 are consistent with the noise criteria specified in SSD-4966.

2.3 Noise Limits at the Nominated Attended Noise Monitoring Locations

The site specific noise limits for the seven nominated attended noise monitoring locations are summarised in **Table 1**.

Locality	Intrusiveness Criteria LAeq(15minute)			Night LA1(1minute) Criterion	
	Day	Evening	Night	Night	
Atkins ¹	35	35	35	45	
Clarke ^{1,2}	37	37	37	45	
Hall	35	35	35	45	
Lowrey	35	35	35	45	
Pryce Jones ³	43	43	43	49	
Van der Drift	37	36	35	45	
Greenwood	35	35	35	45	

Table 1 Noise Limits for the Nominated Noise Monitoring Locations

Note 1: Owned by Stratford Coal Pty Ltd

Note 2: Criteria adopted from Bagnall as a guide only and are not definitive at this location.

Note 3: Land subject to acquisition upon request.

2.4 Assessment of Low-frequency Emissions

To address the low-frequency noise assessment issues raised in the 2014 Independent Environmental Audit, as outlined in the VIPAC letter (29N-15-0009-TNT-472681-0, dated 26 February 2015), the following analysis of the operator-attended monitoring data was proposed:

...a full L_{Ceq} minus L_{Aeq} spectrum low frequency analysis will be conducted on all noise compliance measurements where the mine noise contribution is deemed to be the dominant noise source. This will be conducted in accordance with the guidance set out in the INP in accordance with the requirements of Development Consent 23-98/99 Schedule 3 Condition 7(a) and Development Consent 39-02-01 Schedule 2 Condition 6.4C(a)(i).



The low-frequency analysis proposed above shall also serve to meet the *Compliance Monitoring* requirement of Section 5(d) of Appendix 6 *Noise Compliance Assessment* of the Stratford Extension Project Development Consent (SSD-4966, dated 29 May 2015), that states:

...the use of an appropriate modifying factor for low frequency noise to be applied during compliance testing at any individual residence if low frequency noise is present (in accordance with the INP) and before comparison with the specified noise levels in the consent.

At all locations weather conditions were either outside of the consented conditions, SMC was not audible and/or significantly below the relevant noise criteria and was therefore low frequency noise has not been addressed further in this report. The results of the operator attended noise measurements presented in **Section 4**.

3 Operational Noise Monitoring Methodology

3.1 General Requirements

All acoustic instrumentation employed throughout the monitoring programme has been designed to comply with the requirements of AS IEC 61672.1 – 2004 *Electroacoustics—Sound level meters – Specifications*, AS IEC 61672.2-2004, AS IEC 61672.3-2004 and carried current NATA or manufacturer calibration certificates. Instrument calibration was checked before and after each measurement survey, with the variation in calibrated levels not exceeding ± 0.5 dBA.

All operator-attended noise measurements were conducted using a one-third octave integrating Brüel & Kjær Type 2250L (s/n 3003389) and Brüel & Kjær Type 2270 (s/n 2697354) together with a Svantek SV30A acoustical calibrator (s/n 39482).



3.2 Operator-attended Noise Monitoring Locations

Noise monitoring was conducted in accordance with the requirements of the NMP.

Operator-attended noise measurements were conducted during the day, evening and night-time period for a minimum of 15 minutes per period at each of the seven nominated residential noise monitoring locations. The details of the operator-attended SMC operational noise monitoring locations are contained within **Table 2** and shown generally in **Figure 1**. During the operator-attended noise measurements, the character and relative contribution of ambient noise sources and SMC contributions were determined by observations on site.

Monitoring Location	Receiver Type	Resident / Owner	nt / Owner Monitoring Location - MG 56	
			Easting (m)	Northing (m)
Atkins	Residence	Atkins	401544	6447134
Clarke	Residence	Clarke	404406	6445783
Hall	Residence	Hall	398269	6443709
Lowrey	Residence	Lowrey	399193	6445879
Pryce Jones	Residence	Pryce Jones	400807	6441846
Van der Drift	Residence	Van der Drift	400171	6445775
Greenwood	Residence	Greenwood	402617	6440457

Table 2 S	MC Operational Noise Monitoring Locations
-----------	---

The objective of the SMC operational operator-attended noise monitoring was to measure the maximum (LAmax) and the LAeq(15minute) noise level contributions at the nearest potentially affected receptors to determine the noise contribution of mining activities associated with SMC operations over a 15 minute measurement period. During the measurement, the operator also quantifies and characterises the overall levels of ambient noise in the area (i.e. LAmax, LA1, LA10, LA90, and LAeq) over the 15 minute measurement interval.



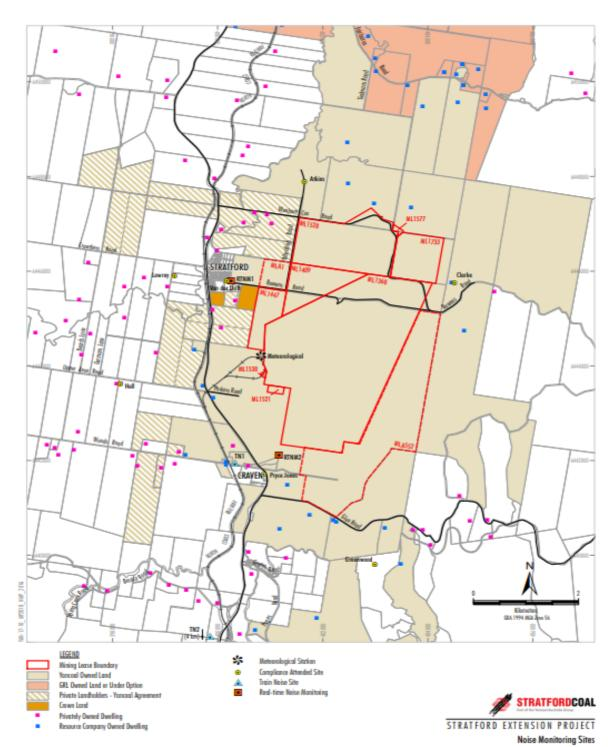


Figure 1 Stratford Mining Complex Attended Noise Monitoring Locations

Source: NMP



4 Results

4.1 **Operator-attended Noise Monitoring - SMC Operational Activity**

Operator-attended noise measurements were conducted during a day, evening and night period between Wednesday 29 January 2020 and Thursday 30 January 2020. Results of the operator-attended noise surveys at residential locations are provided in **Sections 4.1.1** to **4.1.7**.

A summary of the results for the attended noise monitoring are displayed graphically in **Appendix B** showing LAmax, LAeq, and LAeq(<1.25kHz) in 1-second intervals throughout the monitoring survey.

Ambient noise levels presented include all noise sources such as transport (roads, rail and aircraft), fauna (insects, frogs, birds, and bats), farm animals (cows, bulls), the natural environment (wind, wind in trees), domestic noises, other industrial operations as well as SMC noise emissions.

Weather data during the monitoring period has been obtained from the weather station located on the SMC site.

The tables provide the following information:

- Date and start time, operator and equipment details.
- Monitoring location.
- Wind velocity (m/s) and temperature (°C) at the measurement location.
- Typical maximum (LAmax) and contributed LAeq(15minute) noise levels.



4.1.1 Operator-attended Noise Survey Results – 'Atkins'

Results of the operator-attended noise surveys at 'Atkins' are provided in **Table 3**. Monitoring location 'Atkins' represents residential receptors located to the north of the site.

Period	Date/Start Time/	Primar	y Noise I	Descripto	or dBA (1	.5 minute	:)	Description of Noise Emissions and Typical
	Weather	LAmax	LA1	LA10	LA90	LAeq	LAeq (≤1.25kHz)	Maximum Noise Levels (dBA)
Day	29/1/2020 15:36 28°C 4.5 m/s SSW	60	47	42	34	40	39	Site related noise events: SMC: Audible Haul trucks and dozer 28-36 LAeq(15minute) contribution 33 dBA Other noise events: Wind 35-42 Aeroplane Birdsong 60
Evening	29/1/2020 18:24 27°C 2 m/s SSE	60	43	39	31	37	36	Site related noise events: SMC: Audible Haul trucks 30-42 Dozer 25-35 LAeq(15minute) contribution 35dBA Other noise events: Road traffic 25-42 Birdsong 50-60
Night	30/1/2020 06:14 21°C 1 m/s SW	52	44	37	25	34	31	Site related noise events: SMC: Audible Engine noise 24-30 Road truck descending into pit 34 LAeq(15minute) contribution 27 dBA LAmax contribution 34 dBA Other noise events: Road traffic 25-47 Birdsong 52

 Table 3
 Operator-attended Noise Survey Results - 'Atkins'

SMC operations were audible during all operator attended surveys at this location. The SMC generated LAeq(15minute) noise contributions of 33dBA during the daytime 35 dBA during the evening and 27 dBA during the night-time survey. LAmax noise levels of 34 dBA were measured during the night-time survey.



4.1.2 Operator-attended Noise Survey Results - 'Clarke'

Results of the operator-attended noise surveys at 'Clarke' are provided in **Table 4**. Monitoring location 'Clarke' represents residential receptors located to the east of the site, and is a SMC owned property. The monitoring results at Clarke are used to determine SMC contributions at the 'Bagnall' residence located further to the east.

Clarke	Date/Start Time/	Primar	y Noise	Descripto	Description of Noise Emissions and Typical			
	Weather	LAmax	LA1	LA10	LA90	LAeq	LAeq (≤1.25kHz)	Maximum Noise Levels (dBA)
Day	29/1/20 15:12 27°C 5 m/s SSW	54	47	44	39	42	41	Site related noise events: SMC: Audible Avon north pit operations 37-52 LAeq(15minute) contribution 41 dBA Other noise events:
								Birdsong 54 Livestock 37 Insects 26-30
Evening	29/1/20 18:00 27°C 3 m/s S	50	36	33	29	31	30	Site related noise events: SMC: Audible Engine noise 28-34 LAeq(15minute) contribution 30 dBA Other noise events: Livestock 43-50
Night	30/1/20 5:54 21°C 0.5 m/s WSW	70	58	39	27	44	42	Birdsong 32-38 Site related noise events: SMC: Inaudible Other noise events: Local traffic 70 Birdsong 28-43

Table 4 Operator-attended Noise Survey Results - 'Clarke'

SMC operations were audible during the day and evening operator-attended surveys. SMC operations generated an LAeq(15minute) noise contribution of 41 dBA during the day and 30 dBA during the evening.

Taking into account the distance between the observed SMC operations and the nearest privately owned residence Bagnall, LAeq(15minute) noise levels of 32 dBA during the daytime and 23 dBA during the evening are predicted at the Bagnall location. This figure is considered conservative as it takes into account corrections for propagation distance only (i.e. no shielding due to topography or atmospheric absorption). As such SMC operations are considered to be compliant at the Bagnall location.



4.1.3 Operator-attended Noise Survey Results - 'Hall'

Results of the operator-attended noise surveys at 'Hall' are provided in **Table 5.** Monitoring location 'Hall' represents residential receptors located to the southwest of the site.

Hall	Date/Start Time/	Primar	y Noise I	Descripto	or dBA (1	5 minute)	Description of Noise Emissions and Typical
	Weather	LAmax	LA1	LA10	LA90	LAeq	LAeq (≤1.25kHz)	Maximum Noise Levels (dBA)
Day	29/01/2020 16:05 27°C 4.5m/s SSW	64	52	41	33	41	38	Site related noise events: SMC: Inaudible Other noise events: Insects 31-33 Birds 40-49 Road traffic 51-64
Evening	29/01/2020 19:56 25°C 4 m/s S	52	44	37	31	35	29	Site related noise events: SMC: Faintly Audible General mining operations 27-30 LAeq(15minute) contribution 29 dBA Other noise events: Road traffic 37-46 Insects 30-33 Birds 36-52
Night	29/01/2020 22:47 23°C 2.5 m/s SSW	58	46	43	31	39	22	Site related noise events: SMC: Inaudible Other noise events: Insects 31-33 Road traffic 51-58

 Table 5
 Operator-attended Noise Survey Results - 'Hall'

SMC operations were inaudible during the day and night-time and faintly audible during the evening operator attended noise surveys at this location. The SMC generated LAeq(15minute) noise contributions of 29 dBA during the evening.



4.1.4 Operator-attended Noise Survey Results - 'Lowrey'

Results of the operator-attended noise surveys at 'Lowrey' are provided in **Table 6**. Monitoring location 'Lowrey' represents residential receptors located to the west of the site and west of Bucketts Way.

Period	Date/Start Time/	Primar	y Noise I	Descripto	or dBA (1	.5 minute	·)	Description of Noise Emissions and Typical
	Weather	LAmax	LA1	LA10	LA90	LAeq	LAeq (≤1.25kHz)	Maximum Noise Levels (dBA)
Day	29/1/2020 16:04 27°C 4.5 m/s SSW	50	44	41	33	38	37	Site related noise events: SMC: Barely Audible Haul trucks barely audible in lulls <25 LAeq(15minute) contribution <25 dBA Other noise events: Road traffic 30-37 Birdsong 39-50 Farm equipment 38-46
Evening	29/1/2020 18:49 27°C 2 m/s SSE	65	57	43	31	43	42	Site related noise events: SMC: Audible in lulls Dozer 29 Haul trucks 25-28 LAeq(15minute) contribution 25 dBA Other noise events: Train 59-65 Road traffic 33-45 Aeroplane 41 Dog barking 43
Night	30/1/2020 06:36 21°C 1 m/s WSW	61	59	55	35	49	47	Site related noise events: SMC: Audible Engine noise 28-36 LAeq(15minute) contribution 31 dBA LAmax contribution 36 dBA Other noise events: Road traffic 30-39 Birdsong 38-57 Farm machinery 42-61

Table 6 Attended Noise Survey Results - 'Lowrey'

SMC operations were barely audible during the day and audible during the evening and night-time operator attended noise surveys at this location. SMC operations generated LAeq(15minute) contributions of <25 during the daytime, 25 dBA during the evening and 31 dBA during the night-time. SMC operations generated an LAmax level of 36 dBA during the night-time attended noise survey.



4.1.5 Operator-attended Noise Survey Results - 'Pryce-Jones'

Results of the operator-attended noise surveys at 'Pryce Jones' are provided in **Table 7.** Monitoring location 'Pryce Jones' represents residential receptors located in Craven to the south of the site.

Pryce- Jones	Date/Start Time/	Primar	y Noise I	Descripto	Description of Noise Emissions and Typical			
Weather		LAmax	LA1	LA10	LA90	LAeq	LAeq (≤1.25kHz)	Maximum Noise Levels (dBA)
Day	29/01/2020 15:42 28°C 4.5 m/s SSW	74	65	56	39	53	52	Site related noise events: SMC: Inaudible Other noise events: Insects 36-39 Birds 42-51 Road traffic 63-74
Evening	29/01/2020 19:35 26°C 2.5 m/s S	61	56	43	32	43	42	Site related noise events: SMC: Inaudible Other noise events: Road traffic 48-61 Insects 31-34 Birds 48-54
Night	29/01/2020 22:25 24°C 3.5 m/s SSW	61	51	49	38	45	35	Site related noise events: SMC: Inaudible Other noise events: Frogs / insects 39-53 Road traffic 61

Table 7 Attended Noise Survey Results – 'Pryce Jones'

SMC operations were inaudible during the day, evening and night-time operator attended noise surveys at this location.



4.1.6 **Operator-attended Noise Survey Results – 'Van der Drift'**

Results of the operator-attended noise surveys at 'Van der Drift' are provided in Table 8.

Van der Drift	Date/Start Time/	Primar	y Noise I	Descripto	or dBA (1	.5 minute	:)	Description of Noise Emissions and Typical
Dint	Weather	LAmax	LA1	LA10	LA90	LAeq	LAeq (≤1.25kHz)	Maximum Noise Levels (dBA)
Day	29/01/2020 16:30 28°C 5 m/s SSW	58	48	45	39	42	38	Site related noise events: SMC: Inaudible Other noise events: Insects 32-34 Wind related noise 35-40 Birds 41-58 Road traffic 47-58
Evening	29/01/2019 20:27 24°C 2.5 m/s S	64	55	47	36	44	35	Site related noise events: SMC: Audible General mining operations 30-35 LAeq(15minute) contribution 33 dBA Other noise events: Road traffic 54-64 Insects 35-45 Birds 44-56
Night	29/01/2020 23:08 23°C 1 m/s WNW	43	36	33	29	31	29	Site related noise events: SMC: Audible General mining operations 25-36 LAeq(15minute) contribution 29 dBA LAmax contribution 36 dBA Other noise events: Insects 31-33 Birds 40-43

 Table 8
 Attended Noise Survey Results – 'Van der Drift'

SMC operations were inaudible during the evening and night-time operator attended noise surveys at this location. SMC operations generated LAeq(15minute) noise levels of 33 dBA during the evening and 29 dBA during the night-time period. LAmax noise levels of 36 dBA were measured during the night-time survey.



4.1.7 Operator-attended Noise Survey Results – 'Greenwood'

Results of the operator-attended noise surveys at 'Greenwood' are provided in Table 9.

Greenwood	Primar	y Noise	e Descrip	Description of Noise Emissions and Typical				
	Time/ Weather	LAmax	LA1	LA10	LA90	LAeq	LAeq (≤1.25kHz)	Maximum Noise Levels (dBA)
Day	29/01/2020 15:20 27°C 5 m/s SSW	70	60	47	32	47	44	Site related noise events: SMC: Inaudible Other noise events: Wind related noise 30-41 Birds 32-60
Evening	29/01/2020 19:12 26°C 3 m/s SSE	62	48	44	35	40	29	Site related noise events: SMC: Inaudible Other noise events: Insects 34-36 Birds 39-53
Night	29/01/2020 22:00 24°C 3 m/s S	49	46	41	40	41	15	Site related noise events: SMC: Inaudible Other noise events: Insects 38-42 Bird 49

 Table 9
 Attended Noise Survey Results - 'Greenwood'

SMC operations were inaudible during all operator-attended noise surveys at this location.

4.2 **RTNM Verification Monitoring**

Results of the operator-attended noise surveys at 'RTNM1' and 'RTNM2' are provided in Table 10.

 Table 10
 Attended Noise Survey Results - Real Time Noise Monitoring Locations

Location and	Date/Start Time/	Primar	y Noise D	Descripto	Description of Noise Emissions and Typical			
Period Weather		LAmax	LA1	LA10	LA90	LAeq	LAeq (≤1.25kHz)	Maximum Noise Levels (dBA)
RTNM1	29/01/2020 20:48 24°C 2 m/s S	54	48	38	34	37	32	Site related noise events: SMC: Audible General mining operations 34-35 LAeq(15minute) contribution 34 dBA Other noise events: Insects 32-34 Animal 50-54
RTNM2	29/01/2020 21:18 24°C 3 m/s S	42	37	36	33	34	17	Site related noise events: SMC: Not Measurable Other noise events: Frogs / insects 33-35 Wind related noise 39-42



5 **Performance Assessment**

5.1 **Operations**

Results of the operator-attended noise measurements compared with the relevant noise criteria contained in the SMC Development Consent are given in **Table 11**.

	Estimated SMC LAeq(15minute) Noise Level dBA ¹			Noise Criteria LAeq(15minute) dBA			Compliance		
	Day	Eve	Night	Day	Eve	Night	Day	Eve	Night
Atkins	33	35	27	35	35	35	Yes	Yes	Yes
Clarke ²	41	30	I/A ¹	37	37	37	N/A ⁵	N/A ⁵	N/A ⁵
Bagnall ³	32	23	I/A	37	37	37	Yes	Yes	Yes
Hall	I/A	29	I/A	35	35	35	Yes	Yes	Yes
Lowrey	<25	25	31	35	35	35	Yes	Yes	Yes
Pryce Jones	I/A	I/A	I/A	43	43	43	Yes	Yes	Yes
Van der Drift	I/A	33	29	37	36	35	Yes	Yes	Yes
Greenwood	I/A	I/A	I/A	35	35	35	Yes	Yes	Yes

Table 11 Performance Assessment – Operations

Note 1: I/A = Inaudible.

Note 2: Owned by Stratford Coal Pty Ltd. Criteria adopted from Bagnall.

Note 3: Modelled result.

Note 4: Not assessed due to non-compliant weather conditions during the Clarke operator attended measurement.

Note 5: Criteria adopted as a guide only.

Results presented in **Table 11** indicate that SMC operations during the operator-attended noise monitoring at all privately owned locations under applicable weather conditions were compliant with the relevant Development Consent conditions.

5.2 Sleep Disturbance

Results of the night period sleep disturbance measurements compared with the relevant noise criteria contained in the Development Consent are given in **Table 12.**



Table 12 Performance Assessment – Sleep Disturbance

Location	SMC LA1(1minute) Contribution	Noise Criteria LA1(1minute)	Compliance
Atkins	34	45	Yes
Clarke ²	I/A ¹	45	N/A ³
Bagnall	-	45	Yes
Hall	I/A	45	Yes
Lowrey	36	45	Yes
Pryce Jones	I/A	49	Yes
Van der Drift	36	45	Yes
Greenwood	I/A	45	Yes

Note 1: I/A = Inaudible.

Note 2: Owned by Stratford Coal Pty Ltd. Criteria adopted from Bagnall.

Note 3: Criteria adopted as a guide only.

Table 12 indicate that SMC operations during the night-time operator-attended noise monitoring at all privately owned locations under applicable weather conditions were compliant with the relevant Development Consent conditions.

6 Conclusion

SLR was engaged by Stratford Coal Pty Limited to conduct monthly noise monitoring for the Stratford Mining Complex (SMC) operations guided by the requirements of the *Stratford Mining Complex Noise Management Plan* (NMP), Document No. NMP-R03-A, dated 17 June 2019.

Operator-attended noise monitoring was conducted at seven residential receiver locations commencing Wednesday 29 February 2020 and Thursday 30 February 2020 in order to determine the noise performance of the SMC operations against the Development Consent conditions.

Based on the measured SMC noise contribution, compliance with the relevant operational noise criteria was achieved at all noise monitoring locations during the day, evening and night monitoring periods.

Based on the measured SMC noise contribution, compliance with the relevant sleep disturbance noise criteria was achieved at all privately owned noise monitoring locations during the night-time noise monitoring period under applicable weather conditions.





Acoustic Terminology



1. Sound Level or Noise Level

The terms 'sound' and 'noise' are almost interchangeable, except that 'noise' often refers to unwanted sound.

Sound (or noise) consists of minute fluctuations in atmospheric pressure. The human ear responds to changes in sound pressure over a very wide range with the loudest sound pressure to which the human ear can respond being ten million times greater than the softest. The decibel (abbreviated as dB) scale reduces this ratio to a more manageable size by the use of logarithms.

The symbols SPL, L or LP are commonly used to represent Sound Pressure Level. The symbol LA represents A-weighted Sound Pressure Level. The standard reference unit for Sound Pressure Levels expressed in decibels is 2 x 10^{-5} Pa.

2. 'A' Weighted Sound Pressure Level

The overall level of a sound is usually expressed in terms of dBA, which is measured using a sound level meter with an 'A-weighting' filter. This is an electronic filter having a frequency response corresponding approximately to that of human hearing.

People's hearing is most sensitive to sounds at mid frequencies (500 Hz to 4,000 Hz), and less sensitive at lower and higher frequencies. Different sources having the same dBA level generally sound about equally loud.

A change of 1 dB or 2 dB in the level of a sound is difficult for most people to detect, whilst a 3 dB to 5 dB change corresponds to a small but noticeable change in loudness. A 10 dB change corresponds to an approximate doubling or halving in loudness. The table below lists examples of typical noise levels.

Sound Pressure Level (dBA)	Typical Source	Subjective Evaluation	
130	Threshold of pain	Intolerable	
120	Heavy rock concert	Extremely	
110	Grinding on steel	noisy	
100	Loud car horn at 3 m	Very noisy	
90	Construction site with pneumatic hammering		
80	Kerbside of busy street	Loud	
70	Loud radio or television		
60	Department store	Moderate to	
50	General Office	quiet	
40	Inside private office	Quiet to	
30	Inside bedroom	very quiet	
20	Recording studio	Almost silent	

Other weightings (eg B, C and D) are less commonly used than A-weighting. Sound Levels measured without any weighting are referred to as 'linear', and the units are expressed as dB(lin) or dB.

3. Sound Power Level

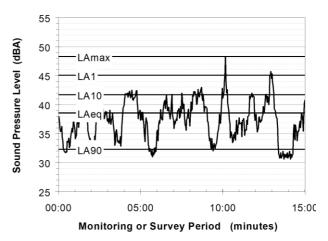
The Sound Power of a source is the rate at which it emits acoustic energy. As with Sound Pressure Levels, Sound Power Levels are expressed in decibel units (dB or dBA), but may be identified by the symbols SWL or LW, or by the reference unit 10^{-12} W.

The relationship between Sound Power and Sound Pressure is similar to the effect of an electric radiator, which is characterised by a power rating but has an effect on the surrounding environment that can be measured in terms of a different parameter, temperature.

4. Statistical Noise Levels

Sounds that vary in level over time, such as road traffic noise and most community noise, are commonly described in terms of the statistical exceedance levels LAN, where LAN is the Aweighted sound pressure level exceeded for N% of a given measurement period. For example, the LA1 is the noise level exceeded for 1% of the time, LA10 the noise exceeded for 10% of the time, and so on.

The following figure presents a hypothetical 15 minute noise survey, illustrating various common statistical indices of interest.



Of particular relevance, are:

- LA1 The noise level exceeded for 1% of the 15 minute interval.
- LA10 The noise level exceeded for 10% of the 15 minute interval. This is commonly referred to as the average maximum noise level.
- LA90 The noise level exceeded for 90% of the sample period. This noise level is described as the average minimum background sound level (in the absence of the source under consideration), or simply the background level.
- LAeq The A-weighted equivalent noise level (basically, the average noise level). It is defined as the steady sound level that contains the same amount of acoustical energy as the corresponding time-varying sound.

5. Frequency Analysis

Frequency analysis is the process used to examine the tones (or frequency components) which make up the overall noise or vibration signal.

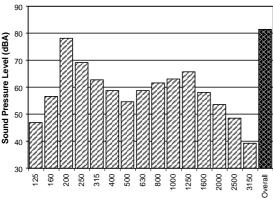
The units for frequency are Hertz (Hz), which represent the number of cycles per second.

Frequency analysis can be in:

- Octave bands (where the centre frequency and width of each band is double the previous band)
- 1/3 octave bands (three bands in each octave band)
- Narrow band (where the spectrum is divided into 400 or more bands of equal width)



The following figure shows a 1/3 octave band frequency analysis where the noise is dominated by the 200 Hz band. Note that the indicated level of each individual band is less than the overall level, which is the logarithmic sum of the bands.



1/3 Octave Band Centre Frequency (Hz)

6. Annoying Noise (Special Audible Characteristics)

A louder noise will generally be more annoying to nearby receivers than a quieter one. However, noise is often also found to be more annoying and result in larger impacts where the following characteristics are apparent:

- Tonality tonal noise contains one or more prominent tones (ie differences in distinct frequency components between adjoining octave or 1/3 octave bands), and is normally regarded as more annoying than 'broad band' noise.
- Impulsiveness an impulsive noise is characterised by one or more short sharp peaks in the time domain, such as occurs during hammering.
- Intermittency intermittent noise varies in level with the change in level being clearly audible. An example would include mechanical plant cycling on and off.
- Low Frequency Noise low frequency noise contains significant energy in the lower frequency bands, which are typically taken to be in the 10 to 160 Hz region.



APPENDIX B

Operator Attended Noise Survey Charts

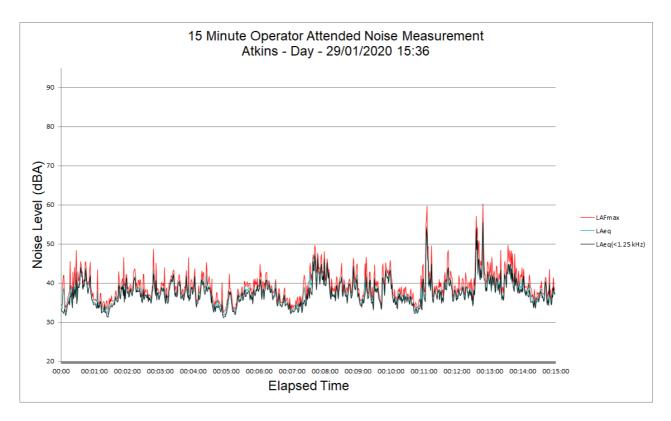
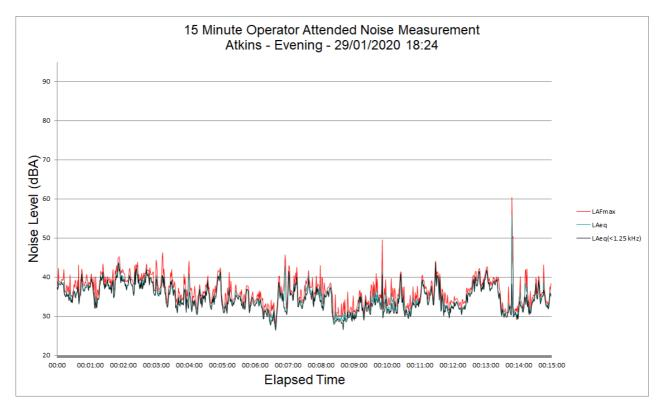


Figure B1 – Day Period – 'Atkins' Operator Attended Noise Survey Results

Figure B2 – Evening Period – 'Atkins' Operator Attended Noise Survey Results



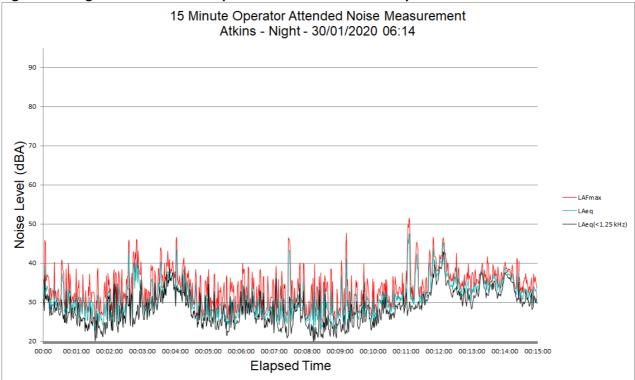
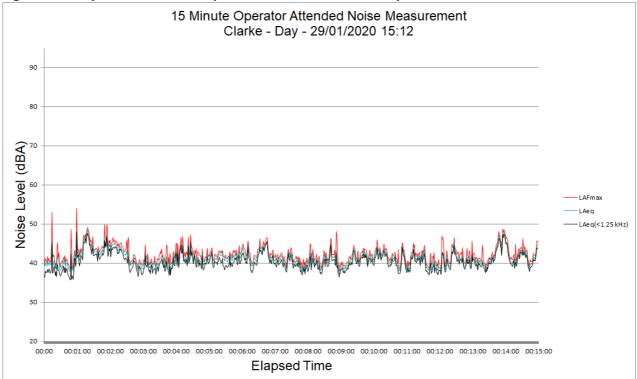


Figure B3 – Night Period – 'Atkins' Operator Attended Noise Survey Results

Figure B4 – Day Period – 'Clarke' Operator Attended Noise Survey Results



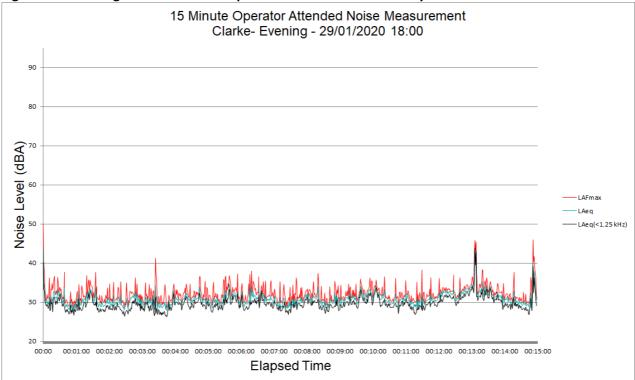
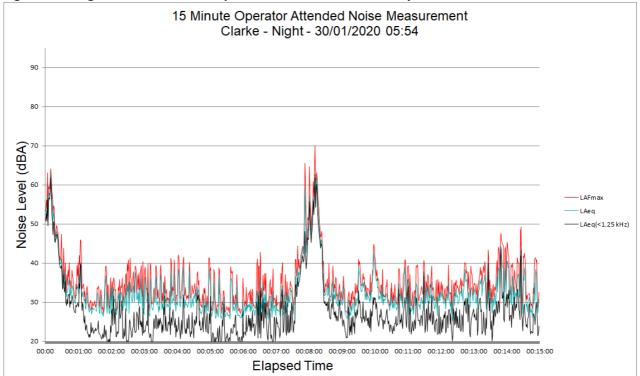


Figure B5 – Evening Period – 'Clarke' Operator Attended Noise Survey Results

Figure B6 – Night Period – 'Clarke' Operator Attended Noise Survey Results



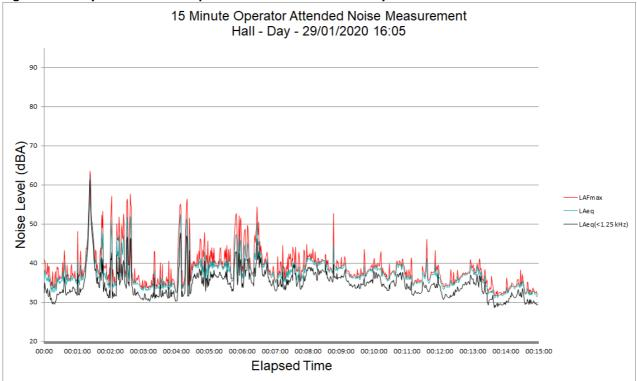
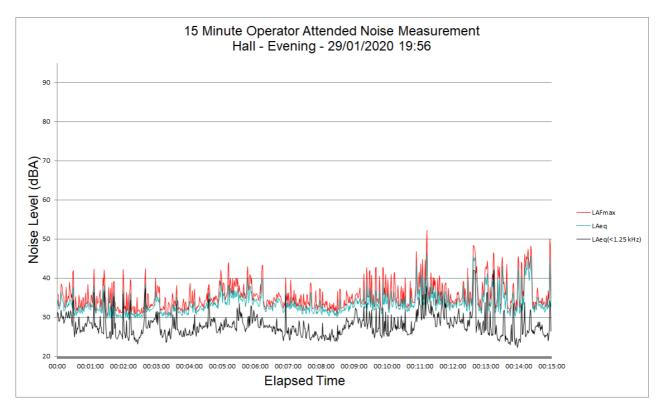


Figure B7 – Day Period – 'Hall' Operator Attended Noise Survey Results

Figure B8 – Evening Period – 'Hall' Operator Attended Noise Survey Results



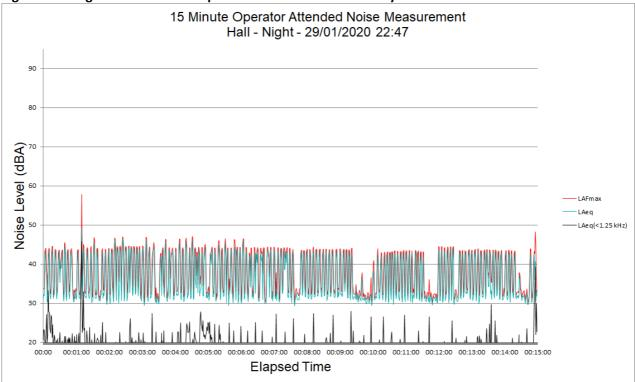
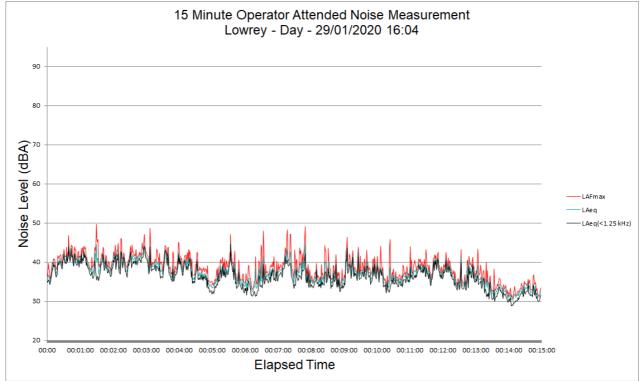


Figure B9 – Night Period – 'Hall' Operator Attended Noise Survey Results

Figure B10 – Day Period – 'Lowrey' Operator Attended Noise Survey Results



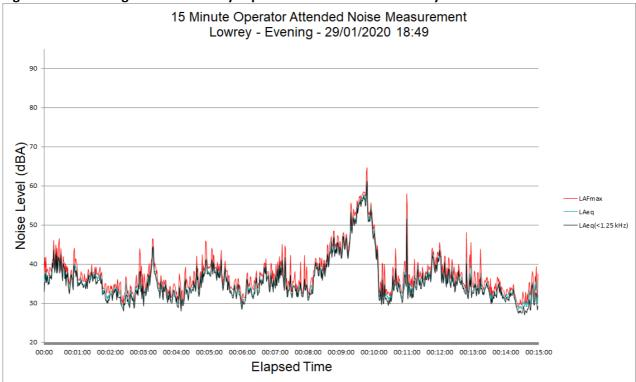
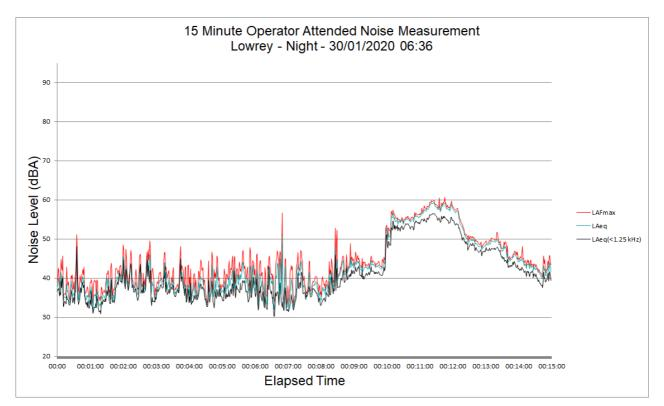


Figure B11 – Evening Period – 'Lowrey' Operator Attended Noise Survey Results

Figure B12 – Night Period – 'Lowrey' Operator Attended Noise Survey Results



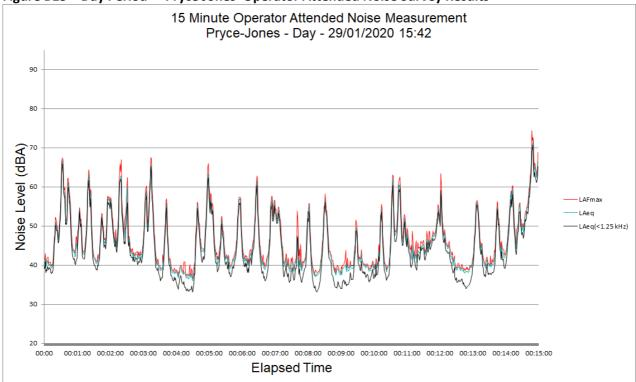
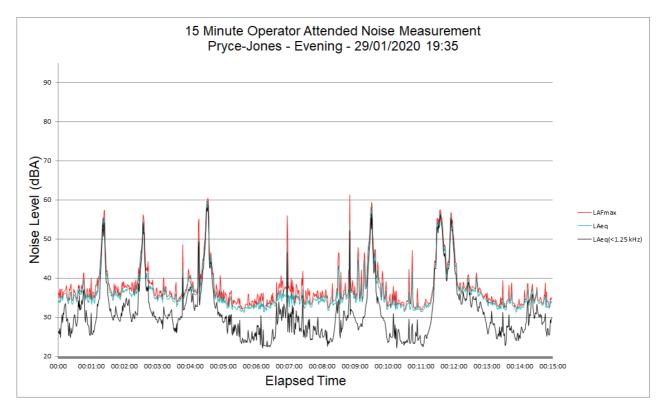


Figure B13 – Day Period – 'Pryce Jones' Operator Attended Noise Survey Results

Figure B14 – Evening Period – 'Pryce Jones' Operator Attended Noise Survey Results



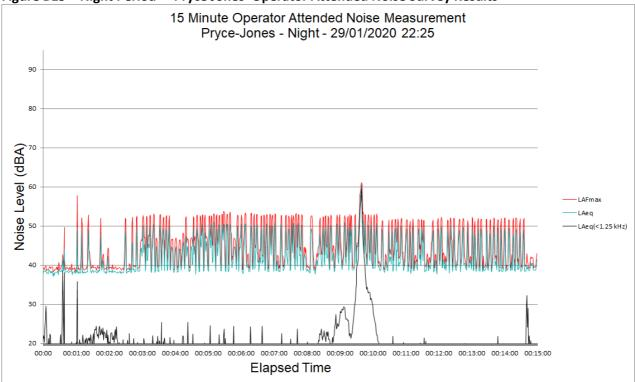
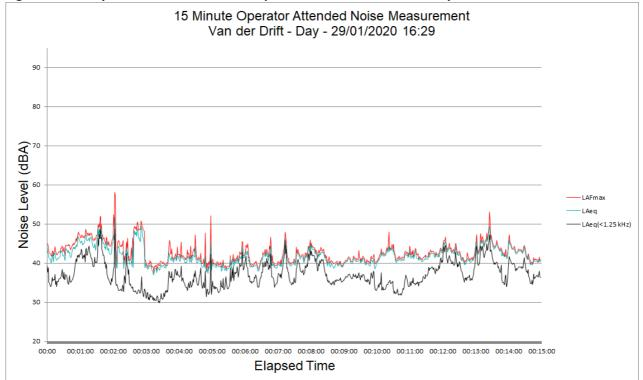


Figure B15 – Night Period – 'Pryce Jones' Operator Attended Noise Survey Results

Figure B16 – Day Period – 'Van der Drift' Operator Attended Noise Survey Results



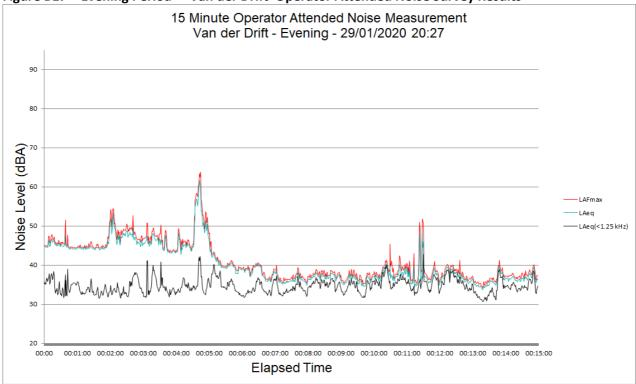
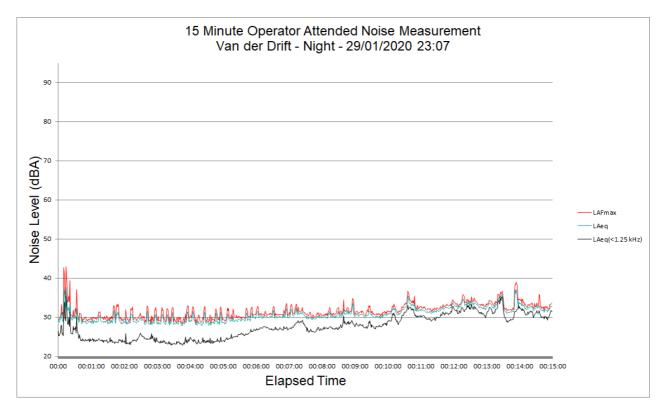


Figure B17 – Evening Period – 'Van der Drift' Operator Attended Noise Survey Results

Figure B18 – Night Period – 'Van der Drift' Operator Attended Noise Survey Results



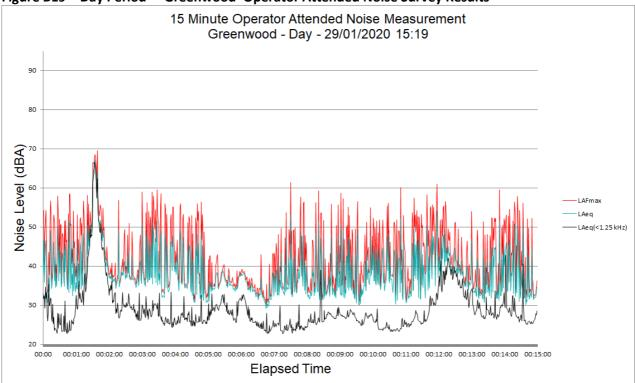
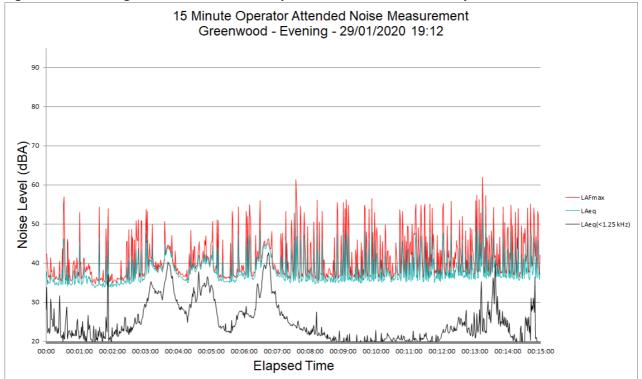


Figure B19 – Day Period – 'Greenwood' Operator Attended Noise Survey Results

Figure B20 – Evening Period – 'Greenwood' Operator Attended Noise Survey Results



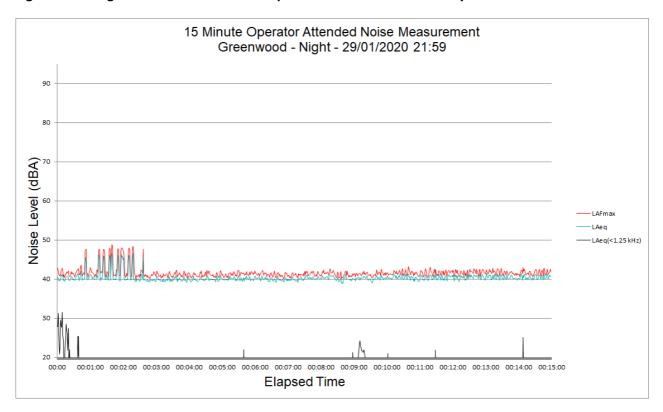
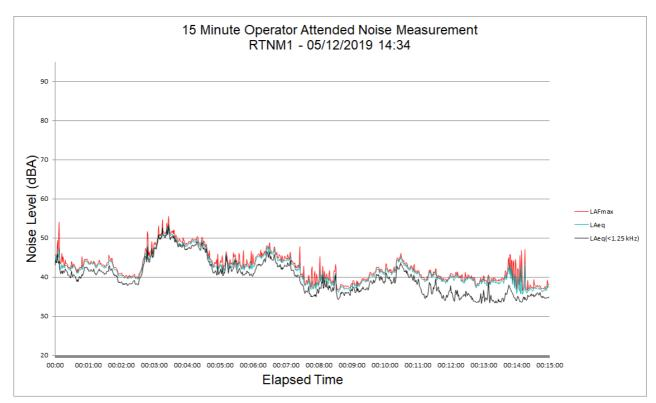


Figure B21 – Night Period – 'Greenwood' Operator Attended Noise Survey Results

Figure B22 – 'RTNM1' Operator Attended Noise Survey Results



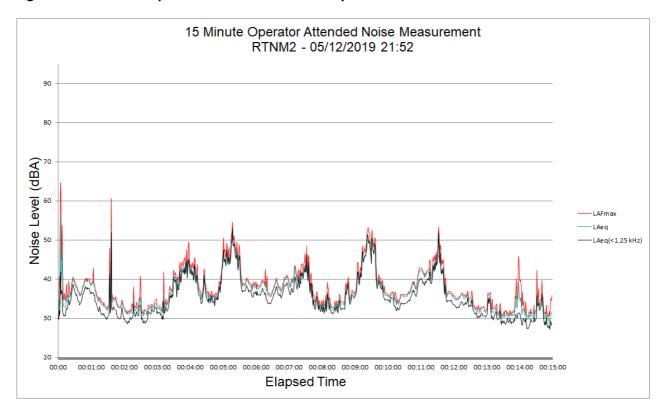


Figure B23 – 'RTNM1' Operator Attended Noise Survey Results

ASIA PACIFIC OFFICES

BRISBANE

Level 2, 15 Astor Terrace Spring Hill QLD 4000 Australia T: +61 7 3858 4800 F: +61 7 3858 4801

МАСКАУ

21 River Street Mackay QLD 4740 Australia T: +61 7 3181 3300

SYDNEY

2 Lincoln Street Lane Cove NSW 2066 Australia T: +61 2 9427 8100 F: +61 2 9427 8200

AUCKLAND

68 Beach Road Auckland 1010 New Zealand T: +64 27 441 7849

CANBERRA

GPO 410 Canberra ACT 2600 Australia T: +61 2 6287 0800 F: +61 2 9427 8200

MELBOURNE

Suite 2, 2 Domville Avenue Hawthorn VIC 3122 Australia T: +61 3 9249 9400 F: +61 3 9249 9499

TOWNSVILLE

Level 1, 514 Sturt Street Townsville QLD 4810 Australia T: +61 7 4722 8000 F: +61 7 4722 8001

NELSON

6/A Cambridge Street Richmond, Nelson 7020 New Zealand T: +64 274 898 628

DARWIN

5 Foelsche Street Darwin NT 0800 Australia T: +61 8 8998 0100 F: +61 2 9427 8200

NEWCASTLE

10 Kings Road New Lambton NSW 2305 Australia T: +61 2 4037 3200 F: +61 2 4037 3201

TOWNSVILLE SOUTH

12 Cannan Street Townsville South QLD 4810 Australia T: +61 7 4772 6500

GOLD COAST

Level 2, 194 Varsity Parade Varsity Lakes QLD 4227 Australia M: +61 438 763 516

PERTH

Ground Floor, 503 Murray Street Perth WA 6000 Australia T: +61 8 9422 5900 F: +61 8 9422 5901

WOLLONGONG

Level 1, The Central Building UoW Innovation Campus North Wollongong NSW 2500 Australia T: +61 404 939 922